

MARK J. EDSALL, P.E., P.P. (NY, NJ & PA)
MICHAEL W. WEEKS, P.E. (NY, NJ & PA)
MICHAEL J. LAMOREAUX, P.E. (NY, NJ, PA, VT, VA & CT)
PATRICK J. HINES
LYLE R. SHUTE, P.E. LEED-AP (NY, NJ, PA)

Main Office 33 Airport Center Drive Suite 202 New Windsor, New York 12553

(845) 567-3100 fax: (845) 567-3232

e-mail: mheny@mhepc.com

Principal Emeritus: RICHARD D. McGOEY, P.E. (NY & PA) WILLIAM J. HAUSER, P.E. (NY, NJ & PA)

TOWN OF NEWBURGH PLANNING BOARD TECHNICAL REVIEW COMMENTS

PROJECT: 349 SOUTH PLANK ROAD-AMENDED SITE PLAN

PROJECT NO.: 19-12

PROJECT LOCATION: SECTION 47, BLOCK 1, LOT 80.1

REVIEW DATE: 7 MAY 2019 MEETING DATE: 16 MAY 2019

PROJECT REPRESENTATIVE: JONATHAN CELLA, P.E.

- 1. The Applicants representative have identified the need for variances for the following: Rear yard setback: 30 feet required- 17 feet proposed Side yard setback: 15 feet required – 13 feet existing and proposed. In addition it appears that the sign will require a variance as it currently encroaches on the NYSDOT right-of-way. A relocated sign should be provided either in compliance with the sign ordinance or a variance sought for the signage.
- 2. It is suggested while the Applicant is at the ZBA that an interpretation that the use as identified as a base for a car service meets personal service store or use definition. Personal service store or use is defined in Section 185-3 as "an establishment or use that primarily renders services to persons rather than engaging in the sale of products, including but not limited to Barber, Hairdresser, Health Spa, Beauty, Tanning, Tattoo and Nail Salons and Parlors, Shoe Repair, Laundry Mat, Dry Cleaner, Tailoring, Dressmaking, Photographic Studio, Pet Grooming, Catering with no on site food service, Express Mail/Courier without warehouse, Travel Agencies and businesses providing similar services. Personal services may include as an accessory use only retail sales of items related to the service being provided. Personal services do not included professional office use or motor vehicle related services."
- **3.** Confirmation of the location of the water and sewer lines should be provided.
- **4.** NYSDOT review of the access drive is required. NYSDOT driveway details will be required for the plan.
- **5.** Proposed striping on the newly paved parking surfaces must be double striped in accordance with Town of Newburgh standards.



- **6.** The Planning Board should evaluate the need for curbing on the site. NYSDOT entrance drive will be required to be curbed in compliance with DOT standards.
- 7. Site lighting appears to utilize existing pole lighting which is not located on the property.
- **8.** It is requested the Applicant identify if the existing structure will be utilized to perform vehicle maintenance and service.
- **9.** A review of the site identifies that the project frontage is completely open to NYS Route 52. Defined NYSDOT commercial access will be required and curbing along the frontage must be provided in association with the proposed landscaping.

Respectfully submitted,

McGoey, Hauser and Edsall Consulting Engineers, D.P.C.

Patrick J. Hines Principal PJH/kbw

TOWN OF NEWBURGH PLANNING BOARD

APPLICATION PACKAGE
for
SUBDIVISIONS,
SITE PLANS,
LOT LINE CHANGES
And
SPECIAL EXCEPTION USE PERMITS

Procedures and Requirements

July 2013

TOWN OF NEWBURGH PLANNING BOARD 308 GARDNERTOWN ROAD NEWBURGH, NEW YORK 12550 (845) 564-7804 fax: (845) 564-7802 planningboard@hvc.rr.com

TO WHOM IT MAY CONCERN:

This package of information and forms is provided at assist the applicant in the preparation of a submission of a site plan, subdivision, lot line change or special exception use permit to the Town of Newburgh Planning Board. In most cases the application will be prepared initially by a licensed professional engineer, architect, surveyor or land planner. Since in almost every case such professional will be required for the process, they should be retained as early as possible.

Procedurally, the applicant should contact the Planning Board to discuss the potential project and obtain the necessary forms and regulations.

The Zoning and Subdivision Regulations of the Town of Newburgh require that the applicant must present plans to the Secretary of the Planning Board. When your application is complete, it will be placed on the next AVAILABLE agenda. Submittals must be handed in to the Planning Board Secretary at least 10 days prior to the next meeting, but the date of the appearance at a meeting will be determined by the next available time slot, not necessarily the next meeting. You will be notified of the date, time and place of your meeting.

A minimum of FOURTEEN (14) sets of FOLDED PLANS for a major or minor subdivision or a site plan must be submitted with a COMPLETED application, and FIFTEEN (15) sets of plans must be submitted if plans need to be submitted to the Town of Newburgh Traffic Consultant. This completed application must include a LONG FORM OR FULL EAF for every project except lot line changes, 2 lot subdivisions under 3 acres or site plans impacting less than one acre, along with a NARRATIVE of the proposed project. The narrative should include the action being taken, the size of the parcel, what zone the parcel is in, the water and sewer information, any Zoning Board of Appeals relief needed, and whether the parcel is on a private or town road. Complex or unusual projects should be discussed in greater detail.

Following the first meeting before the Planning Board the applicant is required to send an Adjoiner Notice to property owners within 500 feet of the parcels in question (please see final page of the package for full instructions).

Upon initial review of a Short Form, the Planning Board may require specific additional environmental information or the preparation of a Long Form. Long Form part 1 should be completed by the applicant. The Board will review and may modify Part 2 prior to making a decision on the SEQRA aspect of the project.

All fees for consulting and professional services that the Planning Board incurs during the review of the applications will be the responsibility of the applicant. An advance deposit for these fees will be required and will be placed in an escrow account with the Town. If the escrow account falls below the 40% of the initial deposit, the applicant will be required to immediately make an additional deposit to the escrow account prior to any further review of the project application by the Planning Board.

Very truly yours,

JOHN P. EWASUTYN, Chairman Town of Newburgh Planning Board

TOWN OF NEWBURGH APPLICATION FOR SUBDIVISION/SITE PLAN REVIEW

RETURN TO: Town of Newburgh Planning Board 308 Gardnertown Road Newburgh, New York 12550

ATE RECEIVED	: TOWN FILE NO:
(Ap	plication fee returnable with this application)
	ision/Site Plan (Project name):
	OMMERCIAL SITE PLAN FOR
	ORTATION NETWORK
	s to be reviewed:
Name	349 S. PLANK ROAD, LLC c/o MICHAEL ZAPPONE
Address	349 SOUTH PLANK ROAD
	NEWBURGH, NEW YORK, 12550
Phone	845-591-8260 mz@alltrans.net
Applicant Infor	mation (If different than owner):
Name	SAME
Address	
Representativ	ve JONATHAN CELLA, P.E.
Phone	845-741-0363
Fax	0.10 / 12 0000
Email	jonathancella@hotmail.com
C-1-1: 1: 1014	TNI N
	Plan prepared by:
Name	JONATHAN CELLA, P.E.
	JONATHAN CELLA, P.E. 51 HUNT ROAD
Name	JONATHAN CELLA, P.E.
Name	JONATHAN CELLA, P.E. 51 HUNT ROAD
Name Address Phone/Fax	JONATHAN CELLA, P.E. 51 HUNT ROAD WALLKILL, NEW YORK 12589 845-741-0363 jonathancella@hotmail.com
Name Address Phone/Fax Location of land	JONATHAN CELLA, P.E. 51 HUNT ROAD WALLKILL, NEW YORK 12589
Name Address Phone/Fax Location of land	JONATHAN CELLA, P.E. 51 HUNT ROAD WALLKILL, NEW YORK 12589 845-741-0363 jonathancella@hotmail.com is to be reviewed: TH PLANK ROAD

8.	Project Description and Purpose of Review:				
	Number of existing le	ots Number of proposed lots			
	Lot line change				
	Site plan review COM	MMERCIAL SITE PLAN OF LOT WITH EXISTING BUILDING			
	Other				
	E PROJECT	NGLE PAGE DESCRIPTION OR NARRATIVE OF			
7.	Easements or other restrictions on property: (Describe generally) EXISTING 15' WIDE SANITARY SEWER EASEMENT ALO				
	(meserine generally)	PROPERTY'S FRONTAGE			
10,		y requests approval by the Planning Board of the above nd scheduling for an appearance on an agenda:			
	Signature	Title PRESIDENT/OWNER/Out			
	Date: 4-30-1	2			
		•			

<u>NOTE:</u> If property abuts and has its access to a County or State Highway or road, the following information must be placed on the subdivision map or site plan: entrance location, entrance profile, sizing of pipe (minimum length of pipe to be 24 feet).

The applicant will also be required to submit an additional set of plans, narrative letter and EAF if referral to the Orange County Planning Department is required under General Municipal Law Section 239.

TOWN OF NEWBURGH PLANNING BOARD

SITE PLAN FOR ALL TRANSPORTATION NETWORK PROJECT NAME

CHECKLIST FOR MAJOR/MINOR SUBDIVISION AND/OR SITE PLAN

I. The following items shall be submitted with a COMPLETED Planning Board Application Form.
1. X Environmental Assessment Form As Required
2. X Proxy Statement
3. X Application Fees
4. X Completed Checklist (Automatic rejection of application without checklist)
II. The following checklist items shall be incorporated on the Subdivision Plat or Site Plan prior to consideration of being placed on the Planning Board Agenda. Non-submittal of the checklist will result in application rejection.
1. X Name and address of applicant
2 Name and address of owner (if different from applicant)
3. X Subdivision or Site Plan and Location
4. X Tax Map Data (Section-Block-Lot)
5. \underline{X} Location map at a scale of 1" = 2,000 ft. or less on a tax map or USCGS map base only with property outlined
6. X Zoning table showing what is required in the particular zone and what applicant is proposing. A table is to be provided for each proposed lot
7. \underline{X} Show zoning boundary if any portion of proposed site is within or adjacent to a different zone
8. X Date of plan preparation and/or plan revisions
9. \underline{X} Scale the plan is drawn to (Max 1" = 100")
10.x North Arrow pointing generally up

11.____ Surveyor,s Certification 12.___ Surveyor's seal and signature 13. X Name of adjoining owners 14. N/A Wetlands and 100 ft. buffer zone with an appropriate note regarding D.E.C. or A.C.O.E. requirements 15. N/A Flood plain boundaries 16. N/A Certified sewerage system design and placement by a Licensed Professional Engineer must be shown on plans in accordance with Local Law #1 1989 17. X Metes and bounds of all lots 18.X Name and width of adjacent streets; the road boundary is to be a minimum of 25 ft. from the physical center line of the street 19. \underline{X} Show existing or proposed easements (note restrictions) 20. X Right-of-way width and Rights of Access and Utility Placement 21. N/A Road profile and typical section (minimum traveled surface, excluding shoulders, is to be 18 ft. wide) 22. X Lot area (in sq. ft. for each lot less than 2 acres) 23. N/A Number of lots including residual lot 24. N/A Show any existing waterways 25. N/A A note stating a road maintenance agreement is to be filed in the County Clerk's Office where applicable 26. X Applicable note pertaining to owners review and concurrence with plat together with owner's signature 27. X Show any improvements, i.e. drainage systems, water lines, sewer lines, etc. 28. Show all existing houses, accessory structures, wells and septic systems on and within 200 ft. of the parcel to be subdivided 29. X Show topographical data with 2 or 5 ft. contours on initial submission

30. X Indicate any reference to a previous subdivision, i.e. filed map number, date and previous lot number 31. N/A If a private road, Town Board approval of name is required, and notes on the plan that no town services will be provided and a street sign (per town specs) is to be furnished and installed 32. N/A Number of acres to be cleared or timber harvested 33. N/A Estimated or known cubic yards of material to be excavated and removed from the site 34. N/A Estimated or known cubic yards of fill required 35. X The amount of grading expected or known to be required to bring the site to readiness 36. $\underline{\mathrm{N/A}}$ Type and amount of site preparation which falls within the 100 ft. buffer strip of wetlands or within the Critical Environmental Area. Please explain in sq. ft. or cubic yards. 37. $\underline{\mathrm{N/A}}$ Any amount of site preparation within a 100 year floodplain or any water course on the site. Please explain in sq. ft. or cubic yards. 38. List of property owners within 500 feet of all parcels to be developed (see attached statement). The plan for the proposed subdivision or site has been prepared in accordance with this checklist. By: JONATHAN CELLA, P.E. Licensed, Professional Date: This list is designed to be a guide ONLY. The Town of Newburgh Planning Board

may require additional notes or revisions prior to granting approval.

Prepared (insert date):

STATEMENT TO APPLICANTS

RE: TOWN OF NEWBURGH CLEARING AND GRADING LAW

The Town of Newburgh Clearing and Grading Control Law requires a separate permit for most site preparation activities, including clearing, grading, tree cutting, excavating and filling. Site preparation activities performed following site plan or subdivision approval by the Planning Board may by exempt from the permit application, public hearing, fee and bonding requirements of the law provided the subdivision or site plan application has been reviewed for conformance with the clearing and grading law and the approval conditioned on compliance with the standards set forth in the law. Completion of the attached form will enable the Planning Board to review your application for conformance with the law's requirements. In the event it is not completed you many be required to apply for a separated permit for your site preparation activities. A sediment and erosion control plan and a plan showing the areas to be cleared, filled, graded or subjected to tree cutting, the types of vegetation affected and the proposed disposition of the destroyed vegetation must accompany the form. A SEQRA long form or full EAF should be utilized to discuss any environmental impacts and must accompany the application.

TOWN OF NEWBURGH APPLICATION FOR CLEARING AND GRADING

Name of applicant: N/A	
Name of owner on premises:	
	ee, agent, architect, engineer or contractor:
	ork will be done:
Section: Block:	Lot: Sub. Div.:
Zoning District of Property:	Size of Lot:
Area of lot to be cleared or graded: _	
Proposed completion of date:	
Name of contractor/agent, if different	than owner:
Address:	
Telephone number:	
Date of Planning Board Approval:	(if required)
I hereby agree to hold the Town of New	wburgh harmless from any claims arising
from the proposed activity.	
Signature of owner:	Date:
Signature of applicant (if different than	1 owner):
TOWN ACTION:	
Examined:	20
Approved:	
Disapproved:	

FEE LAW SUMMARY

PENDING APPLICATIONS

All applicants with matters pending before the Planning Board as of the effective date of this local law shall be required to post as escrow in the manner and upon the terms and conditions set forth below:

- (a) The Planning Board, in consultation with the applicant, shall compute the amount of the escrow to be posted with the Town. Such amount shall be reasonably related to the costs attendant to the Town's review of the application as of the effective date of this local law. Under no circumstances shall the escrow include amounts attributable to any costs incurred by the Town prior to the effective date of this local law.
- (b) Once computed and established by Resolution of the Planning Board, the applicant shall, within fifteen (15) days of said resolution, post escrow fees with the Secretary of the Planning Board. Failure to deliver the said escrow fees may result in delay of the further processing of the application.

SEVERABILITY

In the event a court of law determined that any provision of this chapter is unenforceable, then only that provision shall be affected and all other provisions shall be fully enforceable.

EFFECTIVE DATE:

This local law shall take effect immediately upon filing in the Office of the Secretary of State.

FEE ACKNOWLEDGEMENT

The town of Newburgh Municipal Code sets forth the schedule of fees for applications to the Planning Board. The signing of this application indicates your acknowledgement of responsibility for payment of these fees to the Planning Board for review of this application, including, but not limited to escrow fees for professional services (planner/consultant, engineering, legal), public hearing and site inspection. Applicant's submissions and resubmissions are not complete and will not be considered by the planning board or placed upon its agenda unless all outstanding fees have been paid. Fees incurred after the stamping of plans will remain the responsibility of the applicant prior to approval of a building permit or certificate of occupancy. Fee schedules are available from the Planning Board Secretary and are on the Town's website.

349 S. PLANK ROAD, L.L.C. c/o MICHAEL ZAPPONE

APPLICANT'S NAME (printed)

APPLICANTS SIGNATURE

DATE

Note: if the property abuts and has access to a County or State Highway or road, the following information must be place on the subdivision map; entrance location, entrance profile, sizing of drainage pipe (minimum length of pipe to be twenty-four (24) feet).

PROXY

(OWNER) MICHAEL ZAPPONE	, DEPOSES AND SAYS THAT HE/SHE
RESIDES AT 6819 TURNBERRY ISLE C	T., LAKEWOOD RANCH, FLORIDA 34202
IN THE COUNTY OF MANATER COU	NTY
AND STATE OFFLORIDA	
AND THAT HE/SHE IS THE OWNER	IN FEE OF
349 SOUTH PLANK ROAD, NEWBURGH, NE	W YORK 12550
WHICH IS THE PREMISES DESCRI	BED IN THE FOREGOING
APPLICATION AS DESCRIBED THE	REIN TO THE TOWN OF NEWBURGH
PLANNING BOARD AND JONATHAN	CELLA. P.E. IS AUTHORIZED
TO REPRESENT THEM AT MEETIN	IGS OF SAID BOARD.
DATED: 4-30-19	OWNERS SIGNATURE
	OWNERS NAME (printed)
	Jana Capactor
NAMES OF ADDITIONAL REPRESENTATIVES	WITNESS NAME (printed) PUBLIC
	WITNESS NAME (printed)



PLANNING BOARD DISCLAIMER STATEMENT TO APPLICANTS

The applicant is advised that the Town of Newburgh Municipal Code, which contains the Town's Zoning Law, is subject to amendment. Submission of an application to this Board does not grant the applicant any right to continued review under the Code's current standards and requirements. It is possible that the applicant will be required to meet changed standards or new Code requirements made while the application is pending.

An approval by this Board does not constitute permission, nor grant any right to connect to or use municipal services such as sewer, water or roads. It is the applicant's responsibility to apply for and obtain the Town of Newburgh and other agency approvals not within this Board's authority to grant.

The applicant hereby acknowledges, consents, and agrees to the above.

<u>4-30-19</u> DATED

MICHAEL ZAPPONE
APPLICANT'S NAME (printed)

APPLICANT'S SIGNATURE

DISCLOSURE ADDENDUM STATEMENT TO APPLICATION, PETITION AND REQUEST

Mindful of the provisions of Section 809 of the General Municipal Law of the State of New York, and of the Penal provisions thereof as well, the undersigned applicant states that no State Officer, Officer or Employee of the Town of Newburgh, or Orange County, has any interest, financial or otherwise, in this application or with, or in the applicant as defined in said Statute, except the following person or persons who is or are represented to have only the following type of interest, in the nature and to the extent hereinafter indicated:

X	NONE	
	NAME, ADDRESS, REL (financial or otherwise)	ATIONSHIP OR INTEREST
This application:		t is annexed to and made a part of the petition, igned applicant to the following Board or
	TOWN BOARD PLANNING BOARD	
	ZONING BOARD OF AI ZONING ENFORCEME	PPEALS NT OFFICER
	BUILDING INSPECTOR OTHER	k
4-30	1-16	
DAT	TED TED	INDIVIDUAL APPLICANT

349 S. PLANK ROAD, L.L.C. c/o MICHAEL ZAPPONE

CORPORATE OR PARTNERSHIP APPLICANT

N (Pres.) (Panner) (Vice-Pres.)

(Sec.) (Treas.)

AGRICULTURAL NOTE

(Required to be placed on all plans where property lies within 500 feet of land in active agricultural production or operation)

Property adjacent to lots (1) is in active agricultural operation and production and residents must be aware that such property is protected by New York State "Right to Farm Laws" as regulated by the Department of Agriculture and Markets. From time to time during and prior to the normal growing season land and crops may be sprayed from the ground or by air, manure may be applied, and periodic noise may occur from machinery operation at various times throughout the day. Residents should be aware of this action by the adjacent property owners.

(1) Specific lots adjacent to the active farming area which are impacted shall be inserted in this space.

AGRICULTURAL DATA STATEMENT

N/A

(Required pursuant to Agricultural and Markets Law §305-a for applications for site plan approvals, use variances and subdivision approvals that will occur on property within a County Agricultural District containing an active farm operation or on property with boundaries within five hundred feet of an active farm operation located in a County Agricultural District)

Name and address of the applicant:	, .
Description of the proposed project:	
Location of the proposed project:	
Name(s) and address(cs) of any owner(s) of land within a County Agricultural District containing active farming operations and located within five hundred feet the boundary of the project property:	of
A tax map or other map showing the site of the proposed project relative to the location of the identified farm operations must be attached to this form.	
APPLICANT'S SIGNATURE	
4-30-19	

DATE

ARCHITECTURAL REVIEW

The Town of Newburgh Planning Board had been authorized to act as the Architectural Review Board for all: site plans, projects involving ten or more dwelling units, and any construction that would affect the character of a neighborhood under Section §185-59 of the Town Code (Zoning Law).

In order to perform this task, at some point prior to final approval, the applicant shall provide the Planning Board with elevations of buildings for all sides and a written (separately or on drawings) description of the materials, colors and textures to be used in construction. Plans shall also include topographical information and any screening of portions of the buildings, either existing or proposed.

Samples of the material and colors to be used shall either be submitted to the Planning Board or brought to the meeting at which architectural review will be discussed.

ARCHITECTURAL REVIEW FORM TOWN OF NEWBURGH PLANNING BOARD

DATE:
NAME OF PROJECT:
The applicant is to submit in writing the following items prior to signing of the site plans.
EXTERIOR FINISH (skin of the building):
Type (steel, wood, block, split block, etc.)
COLOR OF THE EXTERIOR OF BUILDING:
ACCENT TRIM:
Location:
Color:
Type (material):
PARAPET (all roof top mechanicals are to be screened on all four sides):
ROOF:
Type (gabled, flat, etc.):
Material (shingles, metal, tar & sand, etc.):
Color:

WINDO	DWS/SHUTTERS:
	Color (also trim if different):
	Type:
DOOR:	S:
	Color:
	Type (if different than standard door entrée):
SIGN:	
	Color:
	Material:
	Square footage of signage of site:
Please r	print name and title (owner, agent, builder, superintendent of job, etc.)
) m
Signatu	re//

LIST OF ADJACENT PROPERTY OWNERS

Within ten business days following the applicant's first appearance before the Planning Board, the applicant shall forward a letter prepared by the Planning Board or an authorized agent of the Planning Board to all property owners within 500 feet of the land involved in the application, as the names of such owners appear on the last completed assessment roll of the Town, notifying the property owners of the receipt of the plat and application, by first class mail. The list of property owners shall be provided to the applicant from the Planning Board, through the Town Assessor's office. The applicant shall thereafter submit a duly executed, notarized affidavit of mailing to the Planning Board. Further appearances before the Planning Board shall be prohibited until an affidavit meeting the requirements has been delivered. In the event a modification to an application proposes an increase in the number of lots or the relocation of a proposed road or drainage basin to a location adjacent to an adjoining property, then a supplementary letter shall be required to be forwarded in the same manner advising of the modification.

April 30, 2019

Town of Newburgh Planning Board Mr. John Ewasutyn, Chairman, and Members of the Planning Board 308 Gardnertown Road, Newburgh, New York 12550

Re: Commercial Site Plan for
All Transportation Network
349 South Plank Road (S/B/L: 47-1-80.1)
Town of Newburgh, Orange County, New York

Dear Chairman Ewasutyn and Members of the Planning Board:

This Planning Board application is to request the change of use of commercial property 349 South Plank Road (New York State Route 52) which is located in the B zoning district. The proposed use of Personal Service is for a personal service use, which is permitted in this district. The site contains one existing building serviced by municipal water and sewer.

The owner/applicant for this project is All Transportation Network, which is a small company providing a personal service to individuals and small groups requiring ground transportation to short and medium distance destinations including but not limited to local and surrounding airports, nights out, entertainment/sporting events, and daily outings. The business has a fleet of twelve (12) vehicles consisting of one (1) 31 passenger bus, one (1) 14 passenger van, one (1) 9 passenger van, four (4) 6 passenger SUVs, and five (5) 3 passenger sedans. The existing 1,900 square foot building will be used for all daily operations including storage and parking of the vehicles, and staging area for employee drop off of personal vehicles and pickup of company vehicles. The building contains approximately 500 square foot office space which will support the subject business.

As the proposed use is a personal car service, employees will only be on site on an as needed basis. Employees will only be onsite for short periods of time to drop off personal vehicles and pick-up of company cars. Passengers will be picked up and dropped off at their off-site points of origins and destinations, respectively. Therefore the nine (9) proposed parking spaces and eight (8) covered parking in the rear of the building (17 total) will be sufficient for all employees' personal cars and company cars.

The majority of the bookings and payment for services will occur either online through a website or over the phone, which will be maintained at an offsite location. The office in the building will be seldom used as passenger trips daily business operations will be conducted from an off-site location. The owner/applicant will have all regular maintenance including but not limited to cleaning, oil changes, and repairs of vehicles conducted off site by other local automobile cleaning and mechanic businesses.

Commercial Site Plan for All Transportation Network 349 South Plank Road (S/B/L: 47-1-80.1) Town of Newburgh, Orange County, New York April 30, 2019 Page 1 of 2 In existing conditions the site contains a gravel parking lot and a one story building. The construction related to the current proposal for this site includes:

- Installation of a redesigned and New York State Department of Transportation (NYSDOT)
 approved access to South Plank Road (New York State Route 52) at the west end of the property
- Parking lot improvements including minor realignment and expansion, regrading, resurfacing, and parking lot striping
- Construction of a roof connected to the rear of the existing building for open air covered parking for fleet vehicles.
- Construction of a dumpster enclosure.
- Creation of new landscaped areas along the property frontage and eastern property line
- Installation of a sign identifying the business per Town guidelines near the proposed new access driveway on the northwest end of the property.

The following area variances will be required for this project:

- 1. Side yard setback area variance for existing building. The existing building is setback 13.0' from the eastern side property line which requires a minimum setback of 15'. No further encroachments of this side yard are proposed.
- 2. Rear yard area variance for proposed covered parking area from the rear southern property line. The required rear yard setback is 30' and a 17' rear yard setback is proposed.

At this time we respectfully request that the above referenced application be placed on the next available Planning Board agenda for initial discussion and referral to the Zoning Board of Appeals. Please do not he he sitate to contact me with any questions and/or concerns related to this matter. Thank you.

Sincerely:

Jonathan Cella, P.E.

51 Hunt Road, Wallkill, New York 12589

845-741-0363 -- jonathancella@hotmail.com

Commercial Site Plan for All Transportation Network 349 South Plank Road (S/B/L: 47-1-80.1) Town of Newburgh, Orange County, New York April 30, 2019 Page 2 of 2

Short Environmental Assessment Form Part 1 - Project Information

Instructions for Completing

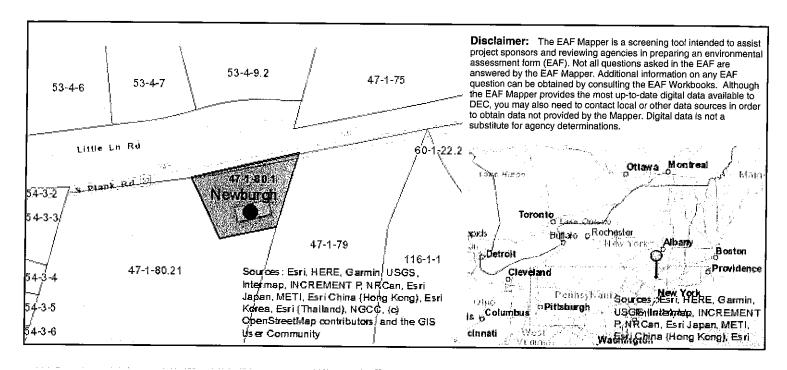
Part 1 – Project Information. The applicant or project sponsor is responsible for the completion of Part 1. Responses become part of the application for approval or funding, are subject to public review, and may be subject to further verification. Complete Part 1 based on information currently available. If additional research or investigation would be needed to fully respond to any item, please answer as thoroughly as possible based on current information.

Complete all items in Part 1. You may also provide any additional information which you believe will be needed by or useful to the lead agency; attach additional pages as necessary to supplement any item.

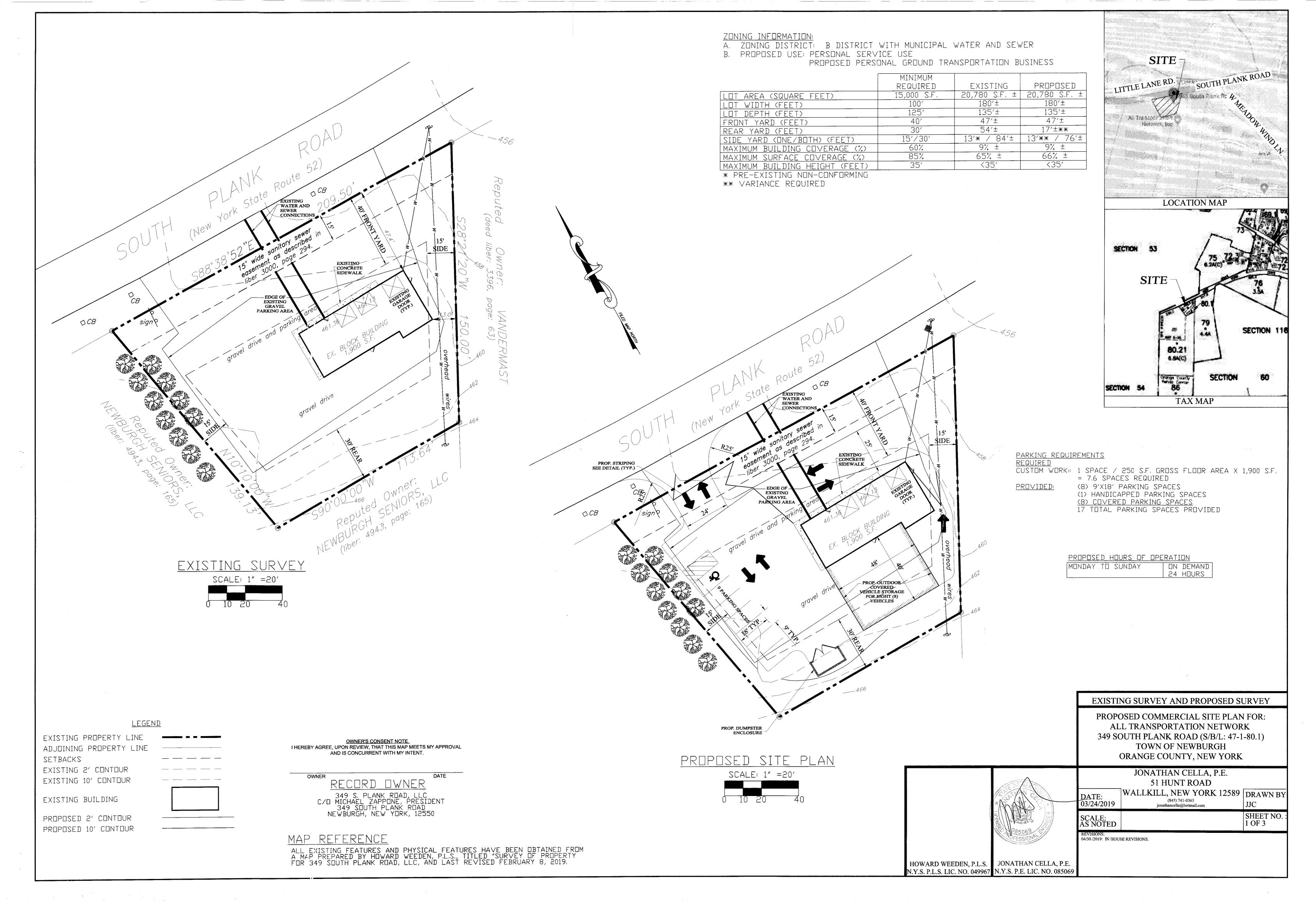
Part 1 – Project and Sponsor Information	·			
349 S. PLANK ROAD, L.L.C., c/o MICHAEL ZAPPONE, PRESIDENT				
Name of Action or Project:		**		
PROPOSED COMMERCIAL SITE PLAN FOR ALL TRANSPORTATION NETWORK				
Project Location (describe, and attach a location map): 349 SOUTH PLANK ROAD (NEW YORK STATE ROUTE 52) (S/B/L: 47-1-80.1), TOWN OF	NEWBURGH, ORANGE COL	JNTY, NEW YORK		
Brief Description of Proposed Action:				
REDEVLOPMENT OF COMMERCIAL SITE THAT CURRENTLY CONTAINS AN EXISTING O	NE STORY 1,900 S.F. BUILDI	NG.		
THE PROPOSED PROJECT CONSISTS OF RECONSTRUCTING THE EXISTING PARKING LO'A NEW ROOF ATTACHED TO THE REAR OF THE BUILDING THAT WOULD CREATE A NE	T, LANDSCAPING THE PROP W COVERED PARKING AREA	ERTY, AND CONSTRUCTING A.		
THE PROPOSED DEVELOPMENT WILL DISTURB LESS THAN 0.4 ACRES OF PROPERTY AN CONTROL MEASURES WILL BE IMPLEMENTED DURING CONSTRUCTION.	ND ALL REQUIRED EROSION	AND SEDIMENTATION		
Name of Applicant or Sponsor:	Telephone: 845-591-826	0		
349 S. PLANK ROAD, L.L.C., c/o MICHAEL ZAPPONE, PRESIDENT	E-Mail: mz@alltrans.net			
Address: 349 SOUTH PLANK ROAD	1	·		
City/PO: NEWBURGH	State: NEW YORK	Zip Code: 12550		
1. Does the proposed action only involve the legislative adoption of a plan, loca administrative rule, or regulation?		NO YES		
If Yes, attach a narrative description of the intent of the proposed action and the environmental resources that may be affected in the municipality and proceed to Part 2. If no, continue to question 2.				
2. Does the proposed action require a permit, approval or funding from any other If Yes, list agency(s) name and permit or approval: APPROVALS REQUIRED FROM	er government Agency?	NO YES		
If Yes, list agency(s) name and permit or approval: APPROVALS REQUIRED FROM PLANNING BOARD, TOWN ZONI	COUNTY PLANNIÑG, TOWN ING BOARD OF APPEALS, A	ND		
3. a. Total acreage of the site of the proposed action?	0.48 acres			
b. Total acreage to be physically disturbed?	0.35 acres			
c. Total acreage (project site and any contiguous properties) owned or controlled by the applicant or project sponsor?	0.48 acres			
4. Check all land uses that occur on, are adjoining or near the proposed action:				
5. ☐ Urban ☐ Rural (non-agriculture) ☐ Industrial ☑ Commercia	l 🗹 Residential (subur	han)		
☐ Forest ☐ Agriculture ☐ Aquatic ☐ Other(Spec	•	, , , , , , , , , , , , , , , , , , ,		
Parkland	y j.			

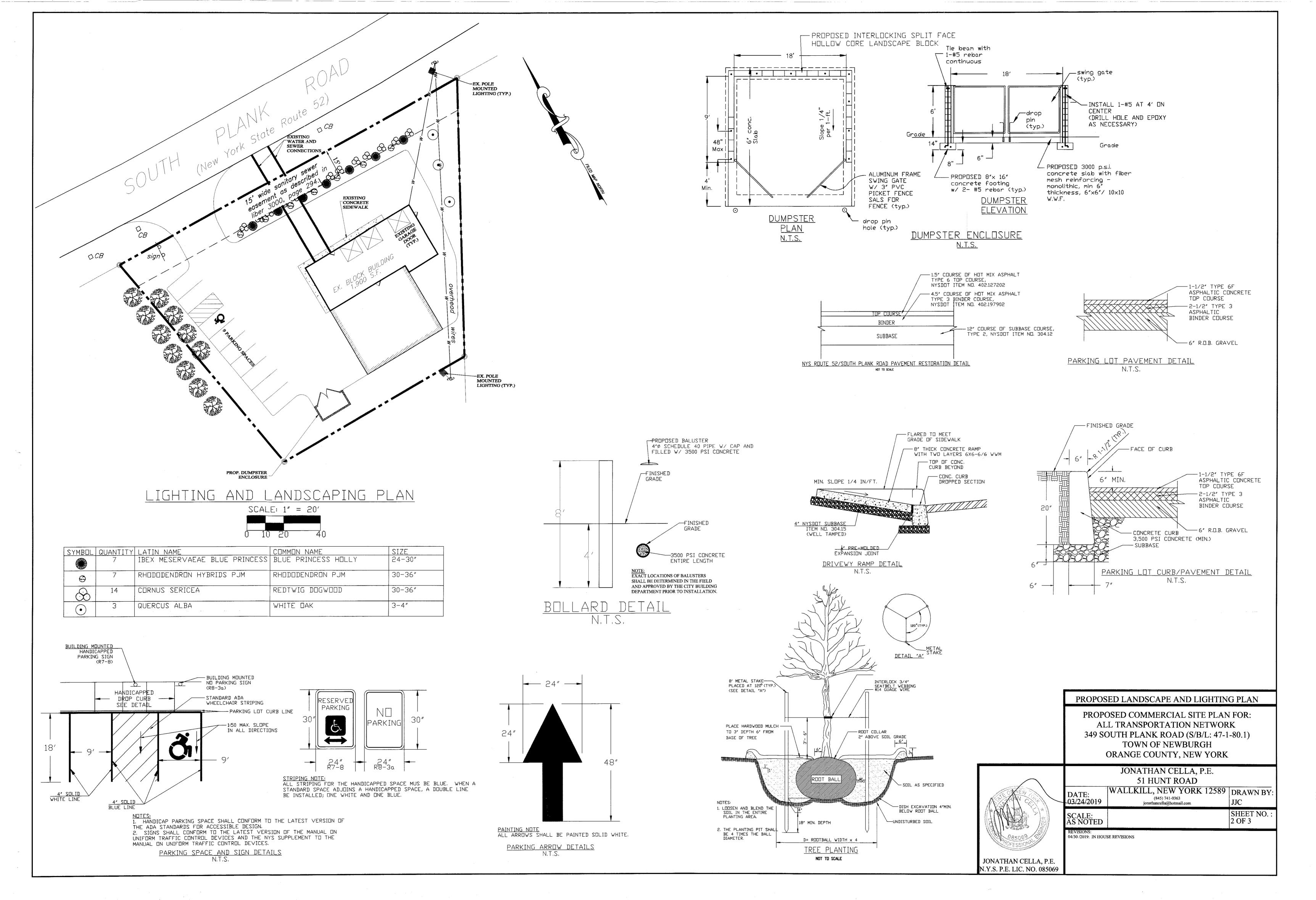
5. Is the proposed action,	NO	YES	N/A
a. A permitted use under the zoning regulations?		V	
b. Consistent with the adopted comprehensive plan?	一		
6. Is the proposed action consistent with the predominant character of the existing built or natural landsca	ane?	NO	YES
Park and the production of the existing built of natural landser	ipe:		V
7. Is the site of the proposed action located in, or does it adjoin, a state listed Critical Environmental Area	a?	NO	YES
If Yes, identify:		V	
8. a. Will the proposed action result in a substantial increase in traffic above present levels?		NO	YES
range and a supplemental in the supplemental in the supplement levels:		V	
b. Are public transportation services available at or near the site of the proposed action?		~	
c. Are any pedestrian accommodations or bicycle routes available on or near the site of the proposed action?	1	~	
9. Does the proposed action meet or exceed the state energy code requirements?		NO	YES
If the proposed action will exceed requirements, describe design features and technologies:	i		>
10. Will the proposed action connect to an existing public/private water supply?		NO	YES
If No, describe method for providing potable water:			•
11. Will the proposed action connect to existing wastewater utilities?		NO	YES
If No, describe method for providing wastewater treatment:		 	
12. a. Does the project site contain, or is it substantially contiguous to, a building, archaeological site, or dis which is listed on the National or State Register of Historic Places, or that has been determined by the	trict	NO	YES
Commissioner of the NYS Office of Parks, Recreation and Historic Preservation to be eligible for listing on State Register of Historic Places?	the		
b. Is the project site, or any portion of it, located in or adjacent to an area designated as sensitive for archaeological sites on the NY State Historic Preservation Office (SHPO) archaeological site inventory?			V
13. a. Does any portion of the site of the proposed action, or lands adjoining the proposed action, contain wetlands or other waterbodies regulated by a federal, state or local agency?		NO	YES
b. Would the proposed action physically alter, or encroach into, any existing wetland or waterbody?	ļ		
If Yes, identify the wetland or waterbody and extent of alterations in square feet or acres:			
		ļ	

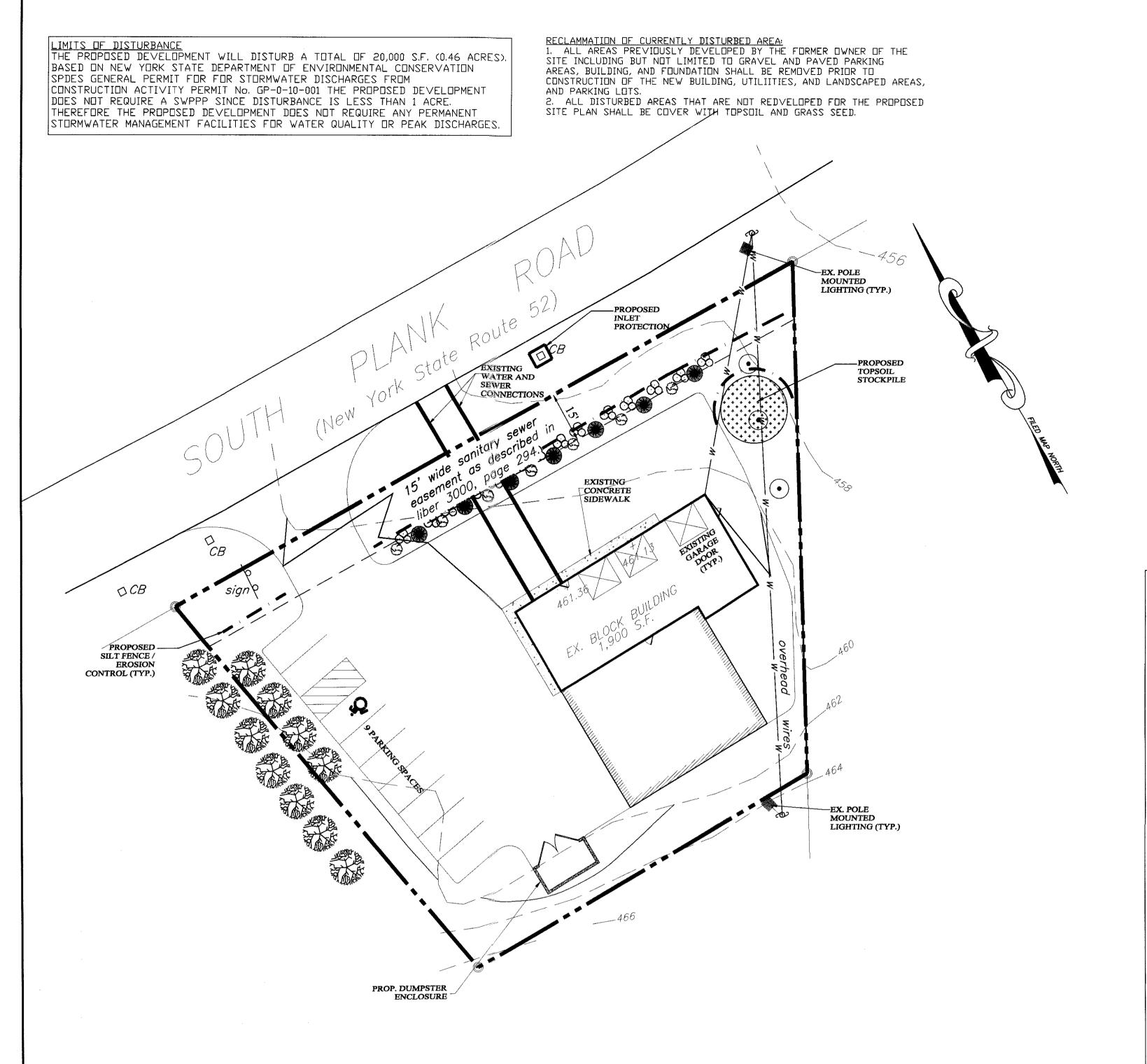
14. Identify the typical habitat types that occur on, or are likely to be found on the project site. Check all that apply:		
☐ Shoreline ☐ Forest ☐ Agricultural/grasslands ☐ Early mid-successional		
■Wetland ■ Urban ☑ Suburban		
15. Does the site of the proposed action contain any species of animal, or associated habitats, listed by the State or Federal government as threatened or endangered? Indiana Bat		YES
		V
16. Is the project site located in the 100-year flood plan?	NO	YES
	~	
17. Will the proposed action create storm water discharge, either from point or non-point sources? If Yes,	NO V	YES
a. Will storm water discharges flow to adjacent properties?	V	
b. Will storm water discharges be directed to established conveyance systems (runoff and storm drains)? If Yes, briefly describe:		<u></u>
STORM WATER DISCHARGES IN EXISTING AND PROPOSED CONDITIONS FLOWS TOWARD AN EXISTING SERIES OF STORM WATER CATCH BASINS AND PIPES ON THE SOUTH SIDE OF NEW YORK STATE ROUTE 52 ALONG THE PROPERTIES FRONTAGE.		
18. Does the proposed action include construction or other activities that would result in the impoundment of water or other liquids (e.g., retention pond, waste lagoon, dam)? If Yes, explain the purpose and size of the impoundment:	NO	YES
	~	
19. Has the site of the proposed action or an adjoining property been the location of an active or closed solid waste management facility? If Yes, describe:	NO	YES
If Yes, describe:		
20. Has the site of the proposed action or an adjoining property been the subject of remediation (ongoing or completed) for hazardous waste?	NO	YES
If Yes, describe:	~	
I CERTIFY THAT THE INFORMATION PROVIDED ABOVE IS TRUE AND ACCURATE TO THE BE MY KNOWLEDGE	ST OF	V
Applicant/spontar/name: fonathan cella, p.e. Date: 04/30/c	4019	? r
Signature:		



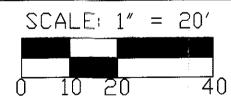
Part 1 / Question 7 [Critical Environmental Area]	No
Part 1 / Question 12a [National or State Register of Historic Places or State Eligible Sites]	No No
Part 1 / Question 12b [Archeological Sites]	Yes
Part 1 / Question 13a [Wetlands or Other Regulated Waterbodies]	Yes - Digital mapping information on local and federal wetlands and waterbodies is known to be incomplete. Refer to EAF Workbook.
Part 1 / Question 15 [Threatened or Endangered Animal]	Yes
Part 1 / Question 15 [Threatened or Endangered Animal - Name]	Indiana Bat
Part 1 / Question 16 [100 Year Flood Plain]	No
Part 1 / Question 20 [Remediation Site]	. No







EROSION AND SEDIMENTATION CONTROL PLAN



TEMPORARY VEGETATION NOTES
TEMPORARY VEGETATION SHALL BE USED TO PROTECT AREAS IN EXCESS OF 1/2 ACRE EXPOSED FOR PERIODS OF TWO (2) WEEKS BEFORE OR DURING DEVELOPMENT. A. FIFTY (50) LBS OF NITROGEN, 50 LBS OF APPROVED GRAIN SEED

AND 2 TONS OF HAY MULCH PER ACRE OR B. ON AREAS THAT WILL BE EXPOSED FOR SHORT PERIODS OF TIME AND WHERE WEATHER CONDITIONS ARE CONDUCIVE TO AIRBORNE SAND, TRAPS

TO CONTROL SUCH SAND SHALL BE INSTALLED AS DIRECTED. . ON AREAS SUCH AS TEMPORARY ROADWAYS, WHEN DRY CONDITIONS PREVAIL, THE CONTRACTOR SHALL BE REQUIRED TO APPLY WATER OR CALCIUM CHLORIDE AS REQUIRED TO PREVENT DUST DURING CONSTRUCTION ACTIVITIES.

TEMPORARY SEEDING MIXTURES FOR DISTURBED AREAS
(1) IF SPRING, SUMMER, OR EARLY FALL SEED THE AREA WITH RYEGRASS (ANNUAL OR PERENNIAL) AT 30 LBS PER ACRE. (2) LATE FALL OR EARLY WINTER SEED CERTIFIED 'AROUSTOCK' WINTER RYE (CEREAL RYE) AT 100 LBS PER ACRE (2.5LBS/1,000 S.F.).

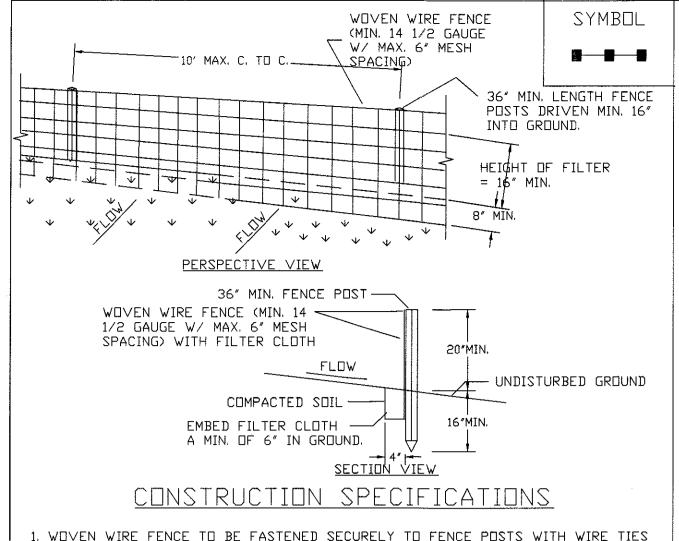
PERMANENT SEEDING MIXTURES FOR DISTURBED AREAS

LBS/ACRE LBS/1000 S.F. VARIETY EMPIRE/PARDEE BIRDSFOOT TREFOIL (1) OR 8 (2) 0.20 COMMON WHITE CLOVER <u>PLUS</u> TALL FESCUE 0.45 KY-31/REBEL 0.05 CUMMON 0.10 PENNFINE/LINN RYEGRASS (PERENNIAL)

(1) ADD INDCULANT IMMEDIATELY PRIOR TO SEEDING (2) MIX 4 LBS EACH OF EMPIRE AND PARDEE OR 4 LBS OF BIRDSFOOT AND 4 LBS WHITE CLOVER PER ACRE.

EROSION CONTROL AND MAINTENANCE SCHEDULE

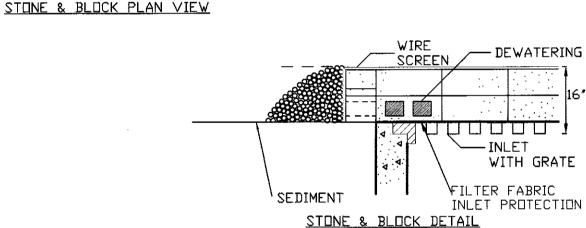
(1) IT IS THE OWNERS' RESPONSIBILITY TO HAVE ALL EROSION AND SEDIMENT CONTROL PRACTICES CHECKED FOR STABILITY AND OPERATION FOLLOWING EVERY RUNDFF-PRODUCING RAINFALL EVENT, BUT IN NO CASE LESS THAN ONCE EVERY WEEK, BY EITHER A NYS PROFESSIONAL ENGINEER OR A CERTIFIED EROSION CONTROL SPECIALIST.
(2) RECORDS OF INSPECTIONS SHALL BE MAINTAINED ON SITE DURING DURATION OF CONSTRUCTION (3) THE NYSDEC AND CITY OF MIDDLETOWN RESERVE THE RIGHT TO VERIFY THAT INSPECTIONS ARE BEING CONDUCTED AND THAT EROSION CONTROL MEASURES ARE IN GOOD CONDITION AND MAY ENFORCE FINES ON THE OWNER IF EROSION CONTROL MEASURES ARE NOT PROPERLY MAINTAINED. (4) MUD, DUST, AND/OR SEDIMENT SHALL NOT ALLOWED TO ACCUMULATE ONTO THE PAVED SURFACE OF EAST MAIN STREET. (5) THE CONTRACTOR SHALL HAVE ADEQUATE EQUIPMENT AND PERSONNEL ON SITE TO SWEEP THE STREET CLEAR OF MUD, DUST, SEDIMENT, AND ANY OTHER FOREIGN MATERIALS ON A DAILY BASIS.



- . WOVEN WIRE FENCE TO BE FASTENED SECURELY TO FENCE POSTS WITH WIRE TIES OR STAPLES, POSTS SHALL BE STEEL EITHER "T" OR "U" TYPE OR HARDWOOD.
- 2. FILTER CLOTH TO BE TO BE FASTENED SECURELY TO WOVEN WIRE FENCE WITH TIES SPACED EVERY 24" AT TOP AND MID SECTION. FENCE SHALL BE WOVEN WIRE, 12 1/2 GAUGE, 6" MAXIMUM MESH OPENING.
- 3. WHEN TWO SECTIONS OF FILTER CLOTH ADJOIN EACH OTHER THEY SHALL BE OVER-LAPPED BY SIX INCHES AND FOLDED. FILTER CLOTH SHALL BE EITHER FILTER X, MIRAFI 100X, STABILINKA T140N, OR APPROVED EQUIVALENT.
- 4. PREFABRICATED UNITS SHALL BE GEOFAB, ENVIROFENCE, OR APPROVED EQUIVALENT.
- 5. MAINTENANCE SHALL BE PERFORMED AS NEEDED AND MATERIAL REMOVED WHEN "BULGES" DEVELOP IN THE SILT FENCE.

U.S. DEPARTMENT OF AGRICULTURE NATURAL RESDURCES CONSERVATION SERVICE SILT FENCE NEW YORK STATE DEPARTMENT OF ENVIRONMENTAL CONSERVATION NEW YORK STATE SOIL & WATER CONSERVATION COMMITTEE

GRAVEL FILTER

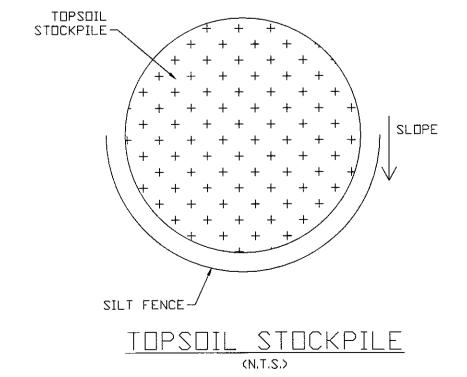


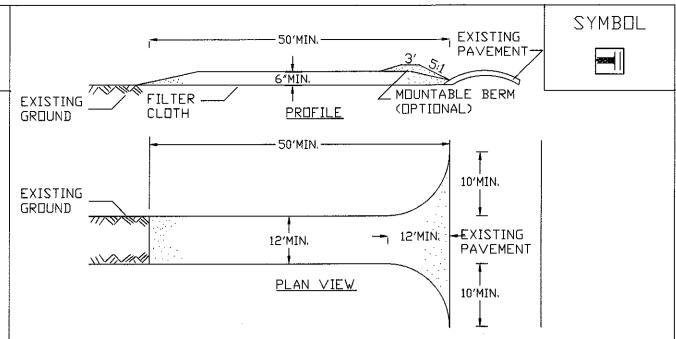
CONSTRUCTION SPECIFICATIONS

- 1. LAY ONE BLOCK ON EACH SIDE OF THE STRUCTURE ON ITS SIDE FOR DEWATERING. 2. HARDWARE CLUTH OR 1/2" WIRE MESH SHALL BE PLACED OVER BLOCK OPENINGS
- 3. USE CLEAN STONE OR GRAVEL 1/2-3/4 INCH IN DIAMETER PLACED 2 INCHES BELCW TOP OF THE BLOCK ON A 2:1 SLOPE OR FLATTER.
- 4. FOR STONE STRUCTURES ONLY, A 1 FOOT THICK LAYER OF THE FILTER STONE WILL BE PLACED AGAINST THE 3 INCH STONE AS SHOWN ON THE DRAWINGS. 5, FILTER FABRIC SHALL HAVE AN EOS OF 40-85, BURLAP MAY BE USED FOR SHORT TERM APPLICATIONS.
- 6. CUT FABRIC FROM A CONTINUOUS ROLL TO ELIMINATE JOINTS, IF MAXIMUM DRAINAGE AREA 1 ACRE

TO SUPPORT STONE.

INLET PROTECTION FOR EXISTING AND PROPOSED CATCH BASINS





CONSTRUCTION SPECIFICATIONS

- 1. STONE SIZE USE 2" STONE, OR RECLAIMED OR RECYCLED CONCRETE EQUIVALENT. 2. LENGTH - NOT LESS THAN 50 FEET (EXCEPT ON A SINGLE RESIDENCE LOT WHERE A 30 FOOT MINIMUM LENGTH WOULD APPLY).
- 3. THICKNESS NOT LESS THAN SIX (6) INCHES.
- 4. WIDTH TWELVE (12) FOOT MINIMUM, BUT NOT LESS THAN THE FULL WIDTH AT POINTS WHERE INGRESS OR EGRESS OCCURS. TWENTY-FOUR (24) FOOT IF SINGLE ENTRANCE TO SITE.
- 5. FILTER CLOTH WILL BE PLACED OVER THE ENTIRE AREA PRIOR TO PLACING OF STONE.
- 6. SURFACE WATER ALL SURFACE WATER FLOWING OR DIVERTED TOWARD CON-STRUCTION ENTRANCES SHALL BE PIPED ACROSS THE ENTRANCE, IF PIPING IS IMPRACTICAL, A MOUNTABLE BERM WITH 5:1 SLOPES WILL BE PERMITTED.
- 7. MAINTENANCE THE ENTRANCE SHALL BE MAINTAINED IN A CONDITION WHICH WILL PREVENT TRACKING OR FLOWING OF SEDIMENT ONTO PUBLIC RIGHTS-OF-WAY, ALL SEDIMENT SPILLED, DROPPED, WASHED OR TRACTED ONTO PUBLIC RIGHTS-OF-WAY
- 8. WHEN WASHING IS REQUIRED, IT SHALL BE DONE ON A AREA STABILIZED WITH STONE AND WHICH DRAINS INTO AN APPROVED SEDIMENT TRAPPING DEVICE.
- 9. PERIODIC INSPECTION AND NEEDED MAINTENANCE SHALL BE PROVIDED AFTER EACH

U.S. DEPARTMENT OF AGRICULTURE NATURAL RESDURCES CONSERVATION SERVICE NEW YORK STATE DEPARTMENT OF ENVIRONMENTAL CONSERVATION NEW YORK STATE SOIL & WATER CONSERVATION COMMITTEE

STABILIZED CONSTRUCTION ENTRANCE

EXCAVATION, FILLING, GRADING, AND STRIPPING ACTIVITIES SHALL BE UNDERTAKEN IN SUCH A MATTER AS TO MINIMIZE THE POTENTIAL OF EROSION AND SEDIMENT AND THE THREAT TO THE HEALTH, SAFETY AND WELFARE OF NEIGHBORING PROPERTY OWNERS AND THE GENERAL PUBLIC. SITE PREPARATION AND CONSTRUCTION SHALL BE FITTED TO THE VEGETATION, TOPOGRAPHY, AND OTHER NATURAL FEATURES OF THE SITE AND SHALL PRESERVE AS MANY OF THESE FEATURES

- 3. THE CONTROL OF EROSION AND SEDIMENT SHALL BE A CONTINUOUS PROCESS UNDERTAKEN AS NECESSARY PRIOR TO, DURING AND AFTER SITE PREPARATION AND CONSTRUCTION.
- 4. THE SMALLEST PRACTICAL AREA OF LAND SHALL BE EXPOSED BY SITE PREPARATION AT ANY GIVEN TIME, THE EXPOSURE OF AREAS BY SITE PREPARATION SHALL BE KEPT TO THE SHORTEST PRACTICAL PERIOD OF TIME PRIOR TO THE CONSTRUCTION OF STRUCTURES OR IMPROVEMENTS
- OR THE RESTORATION OF THE EXPOSED AREAS TO AN ATTRACTIVE NATURAL CONDITION. MULCHING OR TEMPORARY VEGETATION SUITABLE TO THE SITE SHALL BE USED WHERE NECESSARY TO PROTECT AREAS EXPOSED BY SITE PREPARATION, AND PREMANENT VEGEATION WHICH IS WELL ADAPTED TO THE SITE SHALL BE INSTALLED AS SOON AS PRACTICAL. 7. WHERE SLOPES ARE TO BE REVEGATATED IN AREAS EXPODED BY SITE PREPARATION, THE SLOPES SHALL NOT BE OF SUCH STEEPNESS THAT VEGETATION CANNOT BE READILY ESTABLISHED
- OR THAT PROBLEMS OF EROSION OR SEDIMENT MAY RESULT. 8, SITE PREPARATION AND CONSTRUCTION SHALL NOT ADVERSELY AFFECT THE FREE FLOW OF WATER BY ENCROACHING ON, BLOCKING OR RESTRICTING WATERCOURSES. 9. ALL FILL MATERIAL SHALL BE DF COMPOSITION SUITABLE FOR THE ULTIMATE USE OF THE FILL,
- FREE OF RUBBISH, AND CAREFULLY RESTRICTED IN ITS CONTENT OF BRUSH, STUMPS, TREE DEBRIS, ROCKS, FROZEN MATERIAL, AND SOFT OR EASILY COMPRESSIBLE MATERIAL 10. FILL MATERIL SHALL BE COMPACTED SUFFICIENTLY TO PREVENT PROBLEMS OF EROSION, AND WHERE THE MATERIAL IS TO SUPPORT STRUCTURES, IT SHALL BE COMPACTED TO A MINIMUM OF NINETY PERCENT (90%) OF STANDARD PROCTOR WITH PROPER MOISTURE CONTROL
- 11. ALL TOPSOIL WHICH IS EXCAVATED FROM A SITE SHALL BE STOCKPILED AND USED FOR THE RESTORATION OF THE SITE, AND SUCH STOCKPILES, WHERE NECESSARY, SHALL BE SEEDED OR OTHERWISE TREATED TO MINIMIZE THE EFFECTS OF EROSION. 12. PRIDR TO, DURING AND AFTER SITE PREPARATION AND CONSTRUCTION, AN INTEGRATED DRAINAGE
- SYSTEM SHALL BE PROVIDED WHICH AT ALL TIMES MINIMIZES EROSION, SEDIMENT, HAZARDS OF SLOPE INSTABILITY, AND ADVERSE EFFECTS ON NEIGHBORING PROPERTY OWNERS. 13. THE NATURAL DRAINAGE SYSTEM SHALL GENERALLY BE PRESERVED IN PREFERENCE TO MODIFICATIONS
- OF THIS SYSTEM, EXCEPTING WHERE SUCH MODIFICATIONS ARE NECESSARY TO REDUCE LEVELS OF EROSION AND SEDIMENT AND ADVERSE EFFECTS ON NEIGHBORING PROPERTY OWNERS. 14. ALL DRAINAG SYSTEMS SHALL BE DESIGNED TO HANDLE ADEQUATELY ANTICIPATED FLOWS, BOTH
- 15. SUFFICIENT GRADES AND DRAINAGE FACILITES SHALL BE PROVIDED TO PREVENT THE PONDING OF WATER, UNLESS SUCH PONDING IS PROPOSED WITHIN SITE PLANS, IN WHICH EVENT THERE SHALL BE SUFFICIENT WATER FLOW TO MAINTAIN PROPOSED WATER LEVELS AND TO AVOID STAGNATION. 16, THERE SHALL BE PROVIDED WHERE NECESSARY TO MINIMZE EROSION AND SEDIMENT SUCH MEASURES AS MEASURES AS BENCHES, BERMS, TERRACES, DIVERSIONS AND SEDIMENT, DEBRIS AND RETENTION BASINS.
- 17. DRAINAGE SYSTEMS, PLAN TINGS AND OTHER EROSION OR SEDIMENT CONTRO DEVICES SHALL BE MAINTAINED AS FREQUENTLY AS NECESSARY TO PROVIDE ADEQUATE PROTECTION AGAINST EROSION AND SEDIMENT AND

1. 04/30 /2019: IN HOUSE REVISIONS.


TO ENSURE THAT THE FREE FLOW OF WATER IS NOT OBSTRUCTED BY THE ACCUMULATION OF SILT, DEBRIS

OR OTHER MATERIAL OR BY STRUCTURAL DAMAGE.

WITHIN THE SITE AND FROM UPSTREAM DRAINAGE BASIN.

EROSION AND SEDIMENTATION CONTROL PLAN

PROPOSED COMMERCIAL SITE PLAN FOR: ALL TRANSPORTATION NETWORK 349 SOUTH PLANK ROAD (S/B/L: 47-1-80.1) TOWN OF NEWBURGH ORANGE COUNTY, NEW YORK



JONATHAN CELLA, P.E. 51 HUNT ROAD WALLKILL, NEW YORK 12589 DRAWN BY (845) 741-0363 03/24/2019 jonathancella@hotmail.com SHEET NO. SCALE: AS NOTED 3 OF 3

JONATHAN CELLA, P.E N.Y.S. P.E. LIC. NO. 085069