

MARK J. EDSALL, P.E., P.P. (NY, NJ & PA) MICHAEL W. WEEKS, P.E. (NY, NJ & PA) MICHAEL J. LAMOREAUX, P.E. (NY, NJ, PA, VT & VA) MATTHEW J. SICKLER, P.E. (NY & PA) PATRICK J. HINES

Main Office 33 Airport Center Drive Suite 202 New Windsor, New York 12553

(845) 567-3100 fax: (845) 567-3232 e-mail: mheny@mhepc.com

Principal Emeritus: RICHARD D. McGOEY, P.E. (NY & PA) WILLIAM J. HAUSER, P.E. (NY, NJ & PA)

TOWN OF NEWBURGH **PLANNING BOARD TECHNICAL REVIEW COMMENTS**

PROJECT NAME: **BUDGET INN AMENDED SITE PLAN**

PROJECT NO.: 15-05

PROJECT LOCATION: **SECTION 27, BLOCK 2, LOT 21.2**

REVIEW DATE: 12 JUNE 2015 18 JUNE 2015 **MEETING DATE:**

REPRESENTATIVE: MEDENBACH & EGGERS, P.C.

- 1. The project has received Zoning Board of Appeals approval for the existing conditions. The variance should be reviewed to determine if the signage was included in the variance.
- 2. A dumpster enclosure should be addressed on the project site.
- 3. The Applicant's Representative is requested to clarify the use of the existing stockade fence enclosure area on the plan.
- 4. Notes should be added to the plan stating the addition is strictly used for dry storage.

Respectfully submitted,

McGoey, Hauser & Edsall Consulting Engineers, D.P.C.

Patrick J. Hines

NOTES

Premises subject to all rights of the State of New York, for highway purposes, to any lands adjacent to or lying in the bed of NYS Route 9W.
 Premises subject to all rights of way, utility grants or

easements of record, if any. Subsurface structures and easements, if any, not visible or readily apparent are not shown and their location and

extent are not certified. 4. Survey based upon deeds and physical evidence as noted hereon and is subject to any state of facts a

complete title search may reveal.

5. Certifications indicated hereon signify that this survey was prepared in accordance with the existing Code of Practice for Professional Land Surveyors as adopted by the New York State Association of Professional Land Surveyors. Said certifications shall run only to the person so noted. Certifications are not transferable to additional institutions, their successors and/or assigns, or subsequent owners.

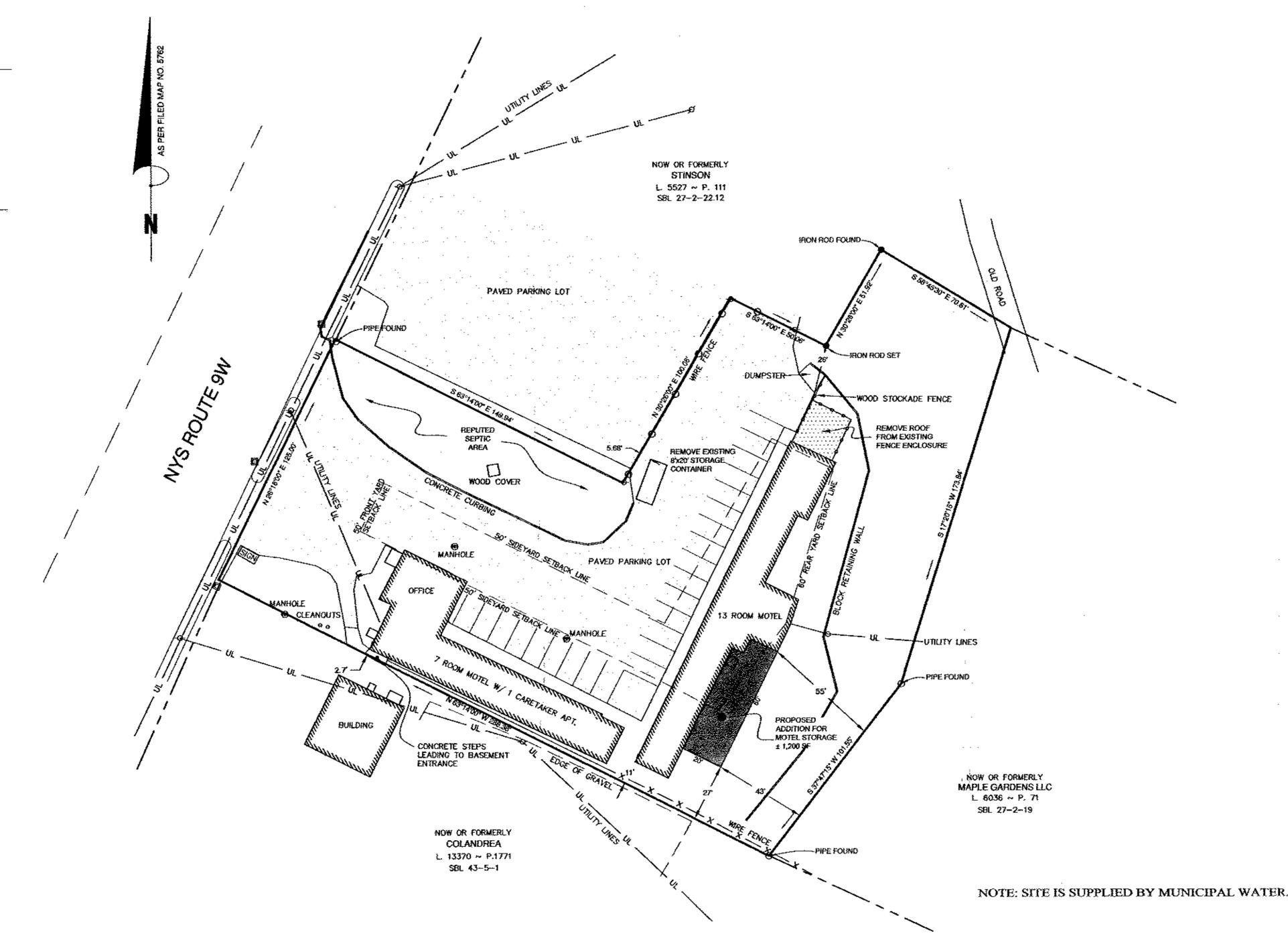
MAP REFERENCE

"Final Plan Lot Line Change for William and Irene Stinson & Harshidhi, INC." dated May 02, 2003 and recorded in the Orange County Clerk's Office on July 31, 2003 as Filed Map No. 319-03.

"Subdivision Map of Lands of Joseph & Antoinette C. Rhoda" recorded in the Orange County Clerk's Office on October 4, 1982 as Filed Map No. 6039.

TAX MAP REFERENCE

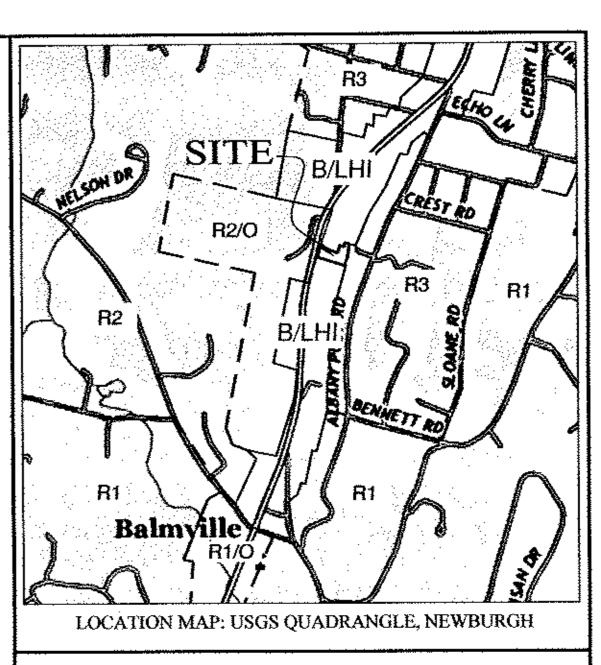
Section 27 - Block 2 - Lot 21



and the contract of the contra

t HEREBY CERTIFY that this map is a true representation of a survey performed by this office in the field on December 4, 2014 in accordance with the existing code of practice for land surveys as adopted by the New York State Association of Professional Land Surveyors. Further use of this document by others not a party to this agreement as of this date cannot be certified.

MAP REVISION DATES REVISION BY DATE HG ADDED SEPTIC AREA 03/25/2015 HG 06/11/2015 ADDED MUNICIPAL WATER NOTE



ZONING REQUIREMENTS FOR TOWN OF NEWBURGH ZONE B DISTRICT/ LHI OVERLAY MOTEL

		REQUIRED	EXISTING	PROPOSED
MINIMUM	Lot Area	5 AC	1.28 AC*	1.28 AC**
	Lot Width	200 FT	125 FT*	125 FT**
	Lot Depth	200 FT	407 FT	407 FT
	Front Yard	50 FT	72 FT	72 FT
	Rear Yard	60 FT	55 FT*	43 FT**
	1 Side Yard	50 FT	2.7 FT*	2.7 FT**
	Both Side Yards	100 FT	29 FT*	29 FT**
	Sign	15 FT	2.8 FT*	2.8 FT**
MAXIMUM	Lot Building Coverage	25%	13%	14%
	Bulding Height	50 ft	< 20 FT	< 20 FT
	Lot Surface Coverage	60%	53%	54%

* Site is a Pre-existing, Non-conforming Lot. * Variance is required for Proposed Storage Area & Sign: APPROVED BY ZBA ON 05/28/2015

CHAIRMAN		
	ENDORSEMENT OF PROPERTY OWNER	
	ny approval to this plat and consent to the filing be of the Orange County Clerk.	

APPROVED BY THE TOWN OF NEWBURGH PLANNING BOARD

OWNER & APPLICANT

(914) 500-3075

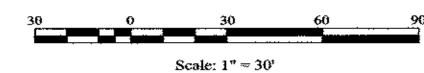
TAX MAP SBL 27-2-21.2 C/O JAY MODWHADIA HARSHIDHI, INC LOT AREA 5202 US RTE 9W NEWBURGH, NY 12550

± 1.28 ACRES

SITE PLAN

BUDGET INN

TOWN OF NEWBURGH ORANGE COUNTY ~ NEW YORK



FEBRUARY 3, 2015

MEDENBACH & EGGERS CIVIL ENGINEERING & LAND SURVEYING, P.C.

