

MARK J. EDSALL, P.E., P.P. (NY, NJ & PA)
MICHAEL W. WEEKS, P.E. (NY, NJ & PA)
MICHAEL J. LAMOREAUX, P.E. (NY, NJ, PA, VT, VA & CT)
PATRICK J. HINES
LYLE R. SHUTE, P.E. LEED-AP (NY, NJ, PA)

Main Office 33 Airport Center Drive Suite 202 New Windsor, New York 12553

(845) 567-3100 fax: (845) 567-3232

e-mail: mheny@mhepc.com

Principal Emeritus: RICHARD D. McGOEY, P.E. (NY & PA) WILLIAM J. HAUSER, P.E. (NY, NJ & PA)

TOWN OF NEWBURGH
PLANNING BOARD
TECHNICAL REVIEW COMMENTS

PROJECT: 39 SOUTH PLANK ROAD

PROJECT NO.: 2018-16

PROJECT LOCATION: SECTION 72, BLOCK13, LOT 5

REVIEW DATE: 27 AUGUST 2018
MEETING DATE: 6 SEPTEMBER 2018
PROJECT REPRESENTATIVE: MASER CONSULTING

- 1. The Applicant's are proposing a change of use from an existing vacant office building to a professional services building located in the B-Zone.
- 2. The existing lot contains several zoning, non conformities including the following:
 - Lot area-13,335 proposed where 15,000 square ft. required
 - Lot width- 50 foot proposed where 100 ft. is required.
 - Front yard- 30.1 foot proposed where 60 ft. is required.
 - One Side yard- 4.4 feet proposed where 15 ft. is required.
 - Both side yards- 21.8 feet provided where 30 ft. are required.
 - Parking- 5 spaces provided where 7 spaces are required.
- **3.** The site is identified as being served by an existing subsurface sanitary sewer disposal system while Town sewer crosses the site with appropriate grades for connection. It is requested the site connect to the town sanitary sewer system eliminating the use of a septic system.
- **4.** The documents submitted identify that the existing access from NYS Route 52 will remain, however NYSDOT will be an involved agency in the SEQR review process.
- **5.** Referral to the Zoning Board of Appeals is required for pre existing non conforming bulk requirements.

Respectfully submitted,

McGoey, Hauser and Edsall Consulting Engineers, D.P.C.

Patrick J. Hines Principal PJH/kbw

TOWN OF NEWBURGH APPLICATION FOR SUBDIVISION/SITE PLAN REVIEW

RETURN TO: Town of Newburgh Planning Board 308 Gardnertown Road Newburgh, New York 12550

(Application fee returnable with this application) 1. Title of Subdivision/Site Plan (Project name): 39 South Plank Road 2. Owner of Lands to be reviewed: Name Milton & Karla Ritter Address 350 North Water Street - Unit 1-9 Newburgh, NY 12550 Phone 914-213-8473 3. Applicant Information (If different than owner): Name Brian Chen & Lixiao Xie Address 11 Rapalje Road Fishkill, NY 12524	DA	ATE RECEIVE	D: TOWN FILE NO: 2018-16
2. Owner of Lands to be reviewed: Name Milton & Karla Ritter Address 350 North Water Street - Unit 1-9 Newburgh, NY 12550 Phone 914-213-8473 3. Applicant Information (If different than owner): Name Brian Chen & Lixiao Xie Address 11 Rapalje Road Fishkill, NY 12524 Representative Phone 917-250-2517 Fax Email c.jiongl@yahoo.com 1. Subdivision/Site Plan prepared by: Name Maser Consulting, P.A. Address 555 Hudson Valley Avenue Suite 101 New Windsor, NY 12553 Phone/Fax 845-564-4495 39 South Plank Road, Newburgh, NY 12550 Zone B Fire District Goodwill Fire			
2. Owner of Lands to be reviewed: Name Milton & Karla Ritter Address 350 North Water Street - Unit 1-9 Newburgh, NY 12550 Phone 914-213-8473 3. Applicant Information (If different than owner): Name Brian Chen & Lixiao Xie Address 11 Rapalje Road Fishkill, NY 12524 Representative Phone 917-250-2517 Fax Email c.jiongl@yahoo.com 1. Subdivision/Site Plan prepared by: Name Maser Consulting, P.A. Address 555 Hudson Valley Avenue Suite 101 New Windsor, NY 12553 Phone/Fax 845-564-4495 39 South Plank Road, Newburgh, NY 12550 Zone B Fire District Goodwill Fire	1	Title of Subdiv	risian/Sita Plan (Prainat nama).
2. Owner of Lands to be reviewed: Name Milton & Karla Ritter Address 350 North Water Street - Unit 1-9 Newburgh, NY 12550 Phone 914-213-8473 3. Applicant Information (If different than owner): Name Brian Chen & Lixiao Xie Address 11 Rapalje Road Fishkill, NY 12524 Representative Phone 917-250-2517 Fax Email c.jiongl@yahoo.com 3. Subdivision/Site Plan prepared by: Name Maser Consulting, P.A. Address 555 Hudson Valley Avenue Suite 101 New Windsor, NY 12553 Phone/Fax 845-564-4495 Location of lands to be reviewed: 39 South Plank Road, Newburgh, NY 12550 Zone B Fire District Goodwill Fire	1.		ank Road
Name Milton & Karla Ritter Address 350 North Water Street - Unit 1-9 Newburgh, NY 12550 Phone 914-213-8473 3. Applicant Information (If different than owner): Name Brian Chen & Lixiao Xie Address 11 Rapalje Road Fishkill, NY 12524 Representative Phone 917-250-2517 Fax Email c.jiongl@yahoo.com 5. Subdivision/Site Plan prepared by: Name Maser Consulting, P.A. Address 555 Hudson Valley Avenue Suite 101 New Windsor, NY 12553 Phone/Fax 845-564-4495 Location of lands to be reviewed: 39 South Plank Road, Newburgh, NY 12550 Zone B Fire District Goodwill Fire		32 30ddi F1	alik Kodu
Address 350 North Water Street - Unit 1-9 Newburgh, NY 12550 Phone 914-213-8473 3. Applicant Information (If different than owner): Name Brian Chen & Lixiao Xie Address 11 Rapalje Road Fishkill, NY 12524 Representative Phone 917-250-2517 Fax Email c.jiongl@yahoo.com 3. Subdivision/Site Plan prepared by: Name Maser Consulting, P.A. Address 555 Hudson Valley Avenue Suite 101 New Windsor, NY 12553 Phone/Fax 845-564-4495 4. Location of lands to be reviewed: 39 South Plank Road, Newburgh, NY 12550 Zone B Fire District Goodwill Fire	2.	Owner of Land	ls to be reviewed:
Address 350 North Water Street - Unit 1-9 Newburgh, NY 12550 Phone 914-213-8473 3. Applicant Information (If different than owner): Name Brian Chen & Lixiao Xie Address 11 Rapalje Road Fishkill, NY 12524 Representative Phone 917-250-2517 Fax Email c.jiongl@yahoo.com 3. Subdivision/Site Plan prepared by: Name Maser Consulting, P.A. Address 555 Hudson Valley Avenue Suite 101 New Windsor, NY 12553 Phone/Fax 845-564-4495 4. Location of lands to be reviewed: 39 South Plank Road, Newburgh, NY 12550 2. Zone B Fire District Goodwill Fire		Name	Milton & Karla Ritter
Newburgh, NY 12550 914-213-8473		Address	350 North Water Street - Unit 1-9
Applicant Information (If different than owner): Name Brian Chen & Lixiao Xie Address 11 Rapalje Road Fishkill, NY 12524 Representative Phone 917-250-2517 Fax Email c.jiong1@yahoo.com Subdivision/Site Plan prepared by: Name Maser Consulting, P.A. Address 555 Hudson Valley Avenue Suite 101 New Windsor, NY 12553 Phone/Fax 845-564-4495 Location of lands to be reviewed: 39 South Plank Road, Newburgh, NY 12550 Fire District Goodwill Fire			
Name Brian Chen & Lixiao Xie Address 11 Rapalje Road Fishkill, NY 12524 Representative Phone 917-250-2517 Fax Email c.jiongl@yahoo.com Subdivision/Site Plan prepared by: Name Maser Consulting, P.A. Address 555 Hudson Valley Avenue Suite 101 New Windsor, NY 12553 Phone/Fax 845-564-4495 Location of lands to be reviewed: 39 South Plank Road, Newburgh, NY 12550 Zone B Fire District Goodwill Fire		Phone	914-213-8473
Name Brian Chen & Lixiao Xie Address 11 Rapalje Road Fishkill, NY 12524 Representative Phone 917-250-2517 Fax Email c.jiongl@yahoo.com Subdivision/Site Plan prepared by: Name Maser Consulting, P.A. Address 555 Hudson Valley Avenue Suite 101 New Windsor, NY 12553 Phone/Fax 845-564-4495 Location of lands to be reviewed: 39 South Plank Road, Newburgh, NY 12550 Zone B Fire District Goodwill Fire			
Address I1 Rapalje Road Fishkill, NY 12524 Representative Phone 917-250-2517 Fax Email c.jiong1@yahoo.com Subdivision/Site Plan prepared by: Name Maser Consulting, P.A. Address 555 Hudson Valley Avenue Suite 101 New Windsor, NY 12553 Phone/Fax 845-564-4495 Location of lands to be reviewed: 39 South Plank Road, Newburgh, NY 12550 Zone B Fire District Goodwill Fire	3.		
Representative Phone 917-250-2517 Fax Email c.jiong1@yahoo.com Subdivision/Site Plan prepared by: Name Maser Consulting, P.A. Address 555 Hudson Valley Avenue Suite 101 New Windsor, NY 12553 Phone/Fax 845-564-4495 Location of lands to be reviewed: 39 South Plank Road, Newburgh, NY 12550 Zone B Fire District Goodwill Fire			
Representative Phone 917-250-2517 Fax Email c.jiong1@yahoo.com Subdivision/Site Plan prepared by: Name Maser Consulting, P.A. Address 555 Hudson Valley Avenue Suite 101 New Windsor, NY 12553 Phone/Fax 845-564-4495 Location of lands to be reviewed: 39 South Plank Road, Newburgh, NY 12550 Zone B Fire District Goodwill Fire		Address	11 Rapalje Road
Representative Phone 917-250-2517 Fax Email c.jiong1@yahoo.com Subdivision/Site Plan prepared by: Name Maser Consulting, P.A. Address 555 Hudson Valley Avenue Suite 101 New Windsor, NY 12553 Phone/Fax 845-564-4495 Location of lands to be reviewed: 39 South Plank Road, Newburgh, NY 12550 Zone B Fire District Goodwill Fire			Fishkill, NY 12524
Phone 917-250-2517 Fax Email c.jiongl@yahoo.com Subdivision/Site Plan prepared by: Name Maser Consulting, P.A. Address 555 Hudson Valley Avenue Suite 101 New Windsor, NY 12553 Phone/Fax 845-564-4495 Location of lands to be reviewed: 39 South Plank Road, Newburgh, NY 12550 Zone B Fire District Goodwill Fire		Representat	ive
Fax Email c.jiong1@yahoo.com Subdivision/Site Plan prepared by: Name		Phone	917-250-2517
Subdivision/Site Plan prepared by: Name Maser Consulting, P.A. Address Suite 101 New Windsor, NY 12553 Phone/Fax 845-564-4495 Location of lands to be reviewed: 39 South Plank Road, Newburgh, NY 12550 Zone B Fire District Goodwill Fire		Fax	
Name Maser Consulting, P.A. Address 555 Hudson Valley Avenue Suite 101 New Windsor, NY 12553 Phone/Fax 845-564-4495 Location of lands to be reviewed: 39 South Plank Road, Newburgh, NY 12550 Zone B Fire District Goodwill Fire			a jiang L@yahaa sam
Name Maser Consulting, P.A. Address 555 Hudson Valley Avenue Suite 101 New Windsor, NY 12553 Phone/Fax 845-564-4495 Location of lands to be reviewed: 39 South Plank Road, Newburgh, NY 12550 Zone B Fire District Goodwill Fire			c.pongr@yanoo.com
Name Maser Consulting, P.A. Address 555 Hudson Valley Avenue Suite 101 New Windsor, NY 12553 Phone/Fax 845-564-4495 Location of lands to be reviewed: 39 South Plank Road, Newburgh, NY 12550 Zone B Fire District Goodwill Fire		Subdivision/Sit	e Plan prepared by:
Address555 Hudson Valley AvenueSuite 101			
Suite 101 New Windsor, NY 12553 Phone/Fax 845-564-4495 Location of lands to be reviewed: 39 South Plank Road, Newburgh, NY 12550 Zone B Fire District Goodwill Fire		Address	555 Hudson Valley Avenue
New Windsor, NY 12553 Phone/Fax 845-564-4495 Location of lands to be reviewed: 39 South Plank Road, Newburgh, NY 12550 Zone B Fire District Goodwill Fire			
Phone/Fax845-564-4495 Location of lands to be reviewed:39 South Plank Road, Newburgh, NY 12550 ZoneB Fire DistrictGoodwill Fire			New Windsor, NY 12553
39 South Plank Road, Newburgh, NY 12550 Zone B Fire District Goodwill Fire		Phone/Fax	845-564-4495
39 South Plank Road, Newburgh, NY 12550 Zone B Fire District Goodwill Fire			
. Zone B Fire District Goodwill Fire	•		
THE PROBLEM GOODWILLING		39 South Pla	nk Road, Newburgh, NY 12550
THE PROBLEM GOODWIN INC		Zone B	Fire District Goodwill Fire
		Tax Man: Secti	on 72 Riock 13 Lot 5

8.	Project Description and Purpose of Review:
	Number of existing lots 1 Number of proposed lots 1
	Lot line change No
	Site plan review Yes
	Clearing and grading No
	Other
PR	OVIDE A WRITTEN SINGLE PAGE DESCRIPTION OR NARRATIVE OF
	IE PROJECT
9.	Easements or other restrictions on property:
	(Describe generally) 20' wide sewer easement across the wooded area towards the rear of the
	property.
10.	The undersigned hereby requests approval by the Planning Board of the above
	identified application and scheduling for an appearance on an agenda:
	Signature Applicant
	organical Control of the Approximation of the Appro
	Date: $08/15/2018$
	<u> </u>

<u>NOTE:</u> If property abuts and has its access to a County or State Highway or road, the following information must be placed on the subdivision map or site plan: entrance location, entrance profile, sizing of pipe (minimum length of pipe to be 24 feet).

The applicant will also be required to submit an additional set of plans, narrative letter and EAF if referral to the Orange County Planning Department is required under General Municipal Law Section 239.

EASEMENT

THIS INDENTURE made this day of 1995 by and between MILTON RITTER, whose address is P.O. Box 386, Newburgh, New York 12550 (the "Grantor") and the TOWN OF NEWBURGH, a municipal corporation of the State of New York, with principal offices at Town Hall, 20-26 Union Avenue Extension, Town of Newburgh, County of Orange, State of New York (the "Town").

WITNESSETH:

The Grantor for and in consideration of the sum of TEN AND NO/100 (\$10.00) DOLLARS and other good and valuable consideration paid by the Town, and a waiver from the Town of any permit fee from Grantor, does hereby grant, convey and release unto the Town, its successors and/or assigns, an easement for the installation of a sewer line (the "Crossroads Sewer Main 1") upon the terms and conditions hereinafter set forth, in, on, under, over and through the property of the Grantor, being Section 72, Block 13, Lot 5, in the Town of Newburgh, County of Orange, State of New York, which easement is more particularly described in Schedule "A" annexed hereto and a temporary easement until construction is completed, which temporary easement is more particularly described in Schedule "B" annexed hereto (collectively the "Easement Premises").

- 1. The Grantor hereby grants and conveys to the Town an easement in, on, under, over and through the Easement Premises for the construction, installation, repair, replacement, maintenance, operation and removal of the Crossroads Sewer Main 1, cleanouts and other such necessary or incidental appurtenances thereto as the Town in its sole judgment shall deem necessary, together with the right for such purposes to enter onto and over the Grantor' property (the "Easement").
- 2. The Grantor hereby further grants and conveys to the Town a temporary easement in, on, under, over and through the Easement Premises for the construction and installation of the Crossroads Sewer Main 1 and such other necessary or incidental appurtenances thereto as the Town in its sole judgment shall deem necessary, together with the right for such purposes to enter onto and over the Grantor's property (the "Temporary Easement").
- 3. The Grantor hereby grants and conveys to the Town the right, at any time, to trim, cut and remove any trees, limbs, shrubs, debris or other objects located within the Easement Premises or the Grantor's property adjacent to the Easement Premises which, in the judgment of the Town, may interfere with, obstruct or endanger the use of the Easement Premises for the Crossroads Sewer Main 1.
- 4. The Town, its successors and/or assigns, covenants and agrees that whenever it or its agents excavate or otherwise disturb the surface of the Easement Premises or adjacent property of the Grantor, it shall, at its cost and expense, restore the

Easement Premises to substantially the same condition as it was in prior to such excavation or disturbance. The Town does hereby hold the Grantor harmless and agrees to pay any and all claims which arise out of the actions of the Town, or its agents, in connection with the exercise of any of its rights in, on, under, over and through the Easement Premises.

- 5. The Grantor hereby agrees that no structures, permanent improvements or obstructions of any kind shall be constructed on the Easement Premises. In addition, the Grantor acknowledges and agrees that, although general landscaping is permitted within the Easement Premises, no trees shall be planted within the Easement Premises or elsewhere on Grantor's property within five (5) feet of the Easement Premises. Notwithstanding the foregoing, the Grantor reserves the right to full use and enjoyment of the Easement Premises, except as otherwise limited herein, provided that such use and enjoyment does not interfere with the Crossroads Sewer Main 1 for which this easement is granted.
- 6. The Grantor expressly grants and conveys to the Town the right to apportion to others this Easement and Temporary Easement, in, on under, over and through the Easement Premises for the Crossroads Sewer Main 1, provided that any such apportionment shall be subject to the covenants, conditions and obligations set forth in paragraphs 4 and 5 herein as if said paragraphs were set forth in full in any such apportionment of these easements.

- 7. The Temporary Easement shall remain in effect until the final completion and acceptance by the Town of Newburgh of the Crossroads Sewer Main 1, at which time the Town's right to use the Temporary Easement shall at once cease and terminate, and the right and title to the Easement Premises which was encumbered by the Temporary Easement shall revert to the Grantor, his successors and/or assigns in title. Notwithstanding anything contained herein to the contrary, the Easement created pursuant to the terms hereof shall remain in full force and effect.
- 8. All rights, title and privileges herein granted, including all benefits and burdens, shall run with the land, shall be binding upon and shall inure to the benefit of the parties hereto, their respective heirs, executors, administrators, successors and/or assigns.

IN WITNESS WHEREOF the parties have executed this indenture as of the day and year first above written.

GRANTOR:

STTTON RETTRE

TOWN OF NEWBURGH:

Bv:

JANE A. SAGER, SUPERVISOR

STATE OF NEW YORK:

: 35.

COUNTY OF ORANGE :

On the day of CORAR 1995 before me personally came MILTON RITTER, to me known and known to me to be the individual described in and who executed the foregoing instrument and acknowledged to me that he executed the same.

Notary Public LEO M. RITTER

Notary Public. State of New York
No. 8587325
Qualified in Dutchess County
Commission Expires March 30, 19

STATE OF NEW YORK:

: ss.

COUNTY OF ORANGE :

On the day of , 1995 before me personally came JANE A. SAGER, to me known who being by me duly sworn, did depose and say that she resides at 16 Floral Drive, Newburgh, New York; that she is the Supervisor of the Town of Newburgh, the municipality described in and which executed the above instrument and she signed the same by authority of the Town Board of said municipality.

Notary Public

STATE OF NEW YORK:

: ss.

COUNTY OF ORANGE :

I, Doris M. Green, certify that I am the duly elected and serving Town Clerk of the Town of Newburgh, a municipal corporation, organized and existing under the laws of the State of New York, and a party to the foregoing instrument; that Jane A. Sager, who signed said instrument on behalf of the Town of Newburgh, was at the time of the execution the duly elected and serving Supervisor of the Town of Newburgh, and that said instrument was duly signed for and on behalf of said Town by authority granted to her by the Town Board of the Town of Newburgh.



VALDINA CONSULTING ENGINEERS

PLEASANT VIEW AVENUE NEWBURGH, N.Y. 12550 914-565-4447

UTILITY EASEMENT DESCRIPTION

THROUGH THE LANDS OF MILTON RITTER

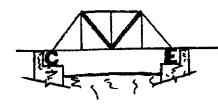
TAX MAP: 572 - B13 - L5

TOWN OF NEWBURGH, ORANGE COUNTY, NEW YORK

All that certain lot, piece or parcel of land situate in the Town of Newburgh, County of Orange, State of New York and being more accurately described as follows:

Beginning at a point on the northwesterly line of lands of the Grantor, said point being N 52°30′00" E 58.1′± along said line from the northwesterly corner of lands of the Grantor; thence, along said line, N 52°30′00" E 20.0′± to a point; thence leaving said line and running through the lands of the Grantor, S 35°32′34" E 50.0′± to a point on the southeasterly line of lands of the Grantor; thence along said line, S 52°30′00" W 20.0′± to a point; thence leaving said line and running through the lands of the Grantor, N 35°32′34" W 50.0′± to the point or place of beginning.

SCHEDULE "A"



VALDINA CONSULTING ENGINEERS

PLEASANT VIEW AVENUE NEWBURGH, N.Y. 12550 914-565-4447

March 30, 1994

CONSTRUCTION EASEMENT DESCRIPTION
THROUGH THE LANDS OF MILTON RITTER

TAX MAP: S72 - B13 - L5

TOWN OF NEWBURGH, ORANGE COUNTY, NEW YORK

All that certain lot, piece or parcel of land situate in the Town of Newburgh, County of Orange, State of New York and being more accurately described as follows:

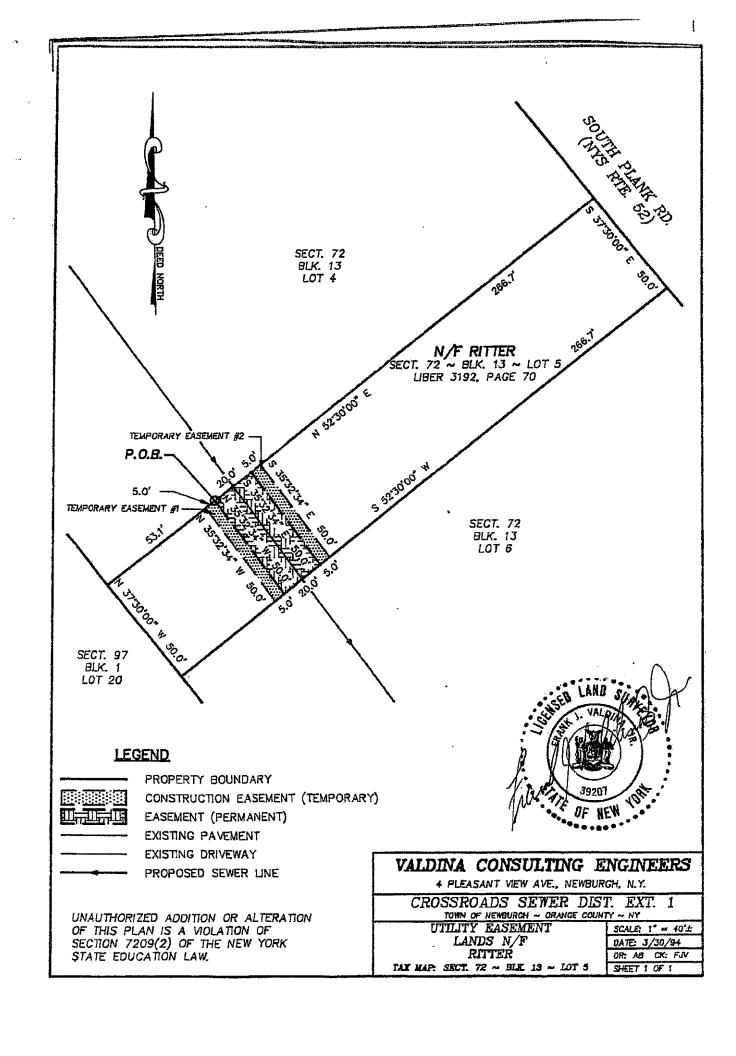
Parcel #1

Beginning at a point on the northwesterly line of lands of the Grantor, said point being N 52°30′00° E 58.1′± along said line from the northwesterly corner of lands of the Grantor; thence, leaving said line and running through the lands of the Grantor, S 35°32′34° E 50.0′± to a point on the southeasterly line of lands of the Grantor; thence along said line, S 52°30′00° W 5.0′± to a point; thence leaving said line and running through the lands of the Grantor, N 35°32′34° W 50.0′± to a point on the aforesaid northwesterly line of lands of the Grantor; thence along said line, N 52°30′00° E 5.0′± to the point or place of beginning.

Parcel #2

Beginning at a point on the northwesterly line of lands of the Grantor, said point being, N $52^{\circ}30'00"$ E $78.1'\pm$ along said line from the northwesterly corner of lands of the Grantor; thence,

along said line, N 52'30'00" E 5.0' \pm to a point; thence leaving said line and running through the lands of the Grantor, S 35'32'34" E 50.0' \pm to a point on the southeasterly line of lands of the Grantor; thence along said line, S 52'30'00" W 5.0' \pm to a point; thence leaving said line and running through the lands of the Grantor, N 35'32'34" W 50.0' \pm to the point or place of beginning.



TOWN OF NEWBURGH PLANNING BOARD

39 South Plank Road PROJECT NAME

CHECKLIST FOR MAJOR/MINOR SUBDIVISION AND/OR SITE PLAN

I. The following items shall be submitted with a COMPLETED Planning Board **Application Form.** 1. X Environmental Assessment Form As Required 2. X Proxy Statement 3. X Application Fees 4. X Completed Checklist (Automatic rejection of application without checklist) II. The following checklist items shall be incorporated on the Subdivision Plat or Site Plan prior to consideration of being placed on the Planning Board Agenda. Non-submittal of the checklist will result in application rejection. 1. X Name and address of applicant 2. X Name and address of owner (if different from applicant) 3. X Site Plan and Location 4. X Tax Map Data (Section-Block-Lot) 5. X Location map at a scale of 1" = 2,000 ft. or less on a tax map or USCGS map base only with property outlined 6. X Zoning table showing what is required in the particular zone and what applicant is proposing. A table is to be provided for each proposed lot 7. X Show zoning boundary if any portion of proposed site is within or adjacent to a different zone 8. X Date of plan preparation and/or plan revisions 9. X Scale the plan is drawn to (Max 1'' = 100')

10. X North Arrow pointing generally up

- 11. N/A Surveyor,s Certification
- 12. N/A Surveyor's seal and signature
- 13. X Name of adjoining owners
- 14. N/A Wetlands and 100 ft. buffer zone with an appropriate note regarding D.E.C. or A.C.O.E. requirements
- 15. N/A Flood plain boundaries
- 16. N/A Certified sewerage system design and placement by a Licensed Professional Engineer must be shown on plans in accordance with Local Law #1 1989
- 17. X Metes and bounds of all lots
- 18. X Name and width of adjacent streets; the road boundary is to be a minimum of 25 ft. from the physical center line of the street
- 19. X Show existing or proposed easements (note restrictions)
- 20. N/A Right-of-way width and Rights of Access and Utility Placement
- 21. N/A Road profile and typical section (minimum traveled surface, excluding shoulders, is to be 18 ft. wide)
- 22. X Lot area (in sq. ft. for each lot less than 2 acres)
- 23. N/A Number of lots including residual lot
- 24. X Show any existing waterways
- 25. N/A A note stating a road maintenance agreement is to be filed in the County Clerk's Office where applicable
- 26. N/A Applicable note pertaining to owners review and concurrence with plat together with owner's signature
- 27. X Show any improvements, i.e. drainage systems, water lines, sewer lines, etc.
- 28. $\underline{N/A}$ Show all existing houses, accessory structures, wells and septic systems on and within 200 ft. of the parcel to be subdivided
- 29. X Show topographical data with 2 or 5 ft. contours on initial submission

30 <u>. N/A</u>	Indicate any reference to a previous subdivision, i.e. filed map number, date and previous lot number
	If a private road, Town Board approval of name is required, and notes on the plan that no town services will be provided and a street sign (per town specs) is to be furnished and installed
32. <u>N/A</u>	Number of acres to be cleared or timber harvested
33. <u>N/A</u>	Estimated or known cubic yards of material to be excavated and removed from the site
34. <u>N/A</u>	Estimated or known cubic yards of fill required
35. <u>N/A</u>	The amount of grading expected or known to be required to bring the site to readiness
:	Type and amount of site preparation which falls within the 100 ft. buffer strip of wetlands or within the Critical Environmental Area. Please explain in sq. ft. or cubic yards.
- 37. <u>N/A</u> 0	Any amount of site preparation within a 100 year floodplain or any water ourse on the site. Please explain in sq. ft. or cubic yards.
	List of property owners within 500 feet of all parcels to be developed (see attached statement).
The pla this che	By:

This list is designed to be a guide ONLY. The Town of Newburgh Planning Board may require additional notes or revisions prior to granting approval.

FEE LAW SUMMARY

PENDING APPLICATIONS

All applicants with matters pending before the Planning Board as of the effective date of this local law shall be required to post as escrow in the manner and upon the terms and conditions set forth below:

- (a) The Planning Board, in consultation with the applicant, shall compute the amount of the escrow to be posted with the Town. Such amount shall be reasonably related to the costs attendant to the Town's review of the application as of the effective date of this local law. Under no circumstances shall the escrow include amounts attributable to any costs incurred by the Town prior to the effective date of this local law.
- (b) Once computed and established by Resolution of the Planning Board, the applicant shall, within fifteen (15) days of said resolution, post escrow fees with the Secretary of the Planning Board. Failure to deliver the said escrow fees may result in delay of the further processing of the application.

<u>SEVERABILITY</u>

In the event a court of law determined that any provision of this chapter is unenforceable, then only that provision shall be affected and all other provisions shall be fully enforceable.

EFFECTIVE DATE:

This local law shall take effect immediately upon filing in the Office of the Secretary of State.

FEE ACKNOWLEDGEMENT

The town of Newburgh Municipal Code sets forth the schedule of fees for applications to the Planning Board. The signing of this application indicates your acknowledgement of responsibility for payment of these fees to the Planning Board for review of this application, including, but not limited to escrow fees for professional services (planner/consultant, engineering, legal), public hearing and site inspection. Applicant's submissions and resubmissions are not complete and will not be considered by the planning board or placed upon its agenda unless all outstanding fees have been paid. Fees incurred after the stamping of plans will remain the responsibility of the applicant prior to approval of a building permit or certificate of occupancy. Fee schedules are available from the Planning Board Secretary and are on the Town's website.

Brian	Chen	& Lix	iao X	ie		
	~			_	-	

APPLICANT'S NAME (printed)

APPLICANTS SIGNATURE

DATE

Note: if the property abuts and has access to a County or State Highway or road, the following information must be place on the subdivision map: entrance location, entrance profile, sizing of drainage pipe (minimum length of pipe to be twenty-four (24) feet).

PLANNING BOARD DISCLAIMER STATEMENT TO APPLICANTS

The applicant is advised that the Town of Newburgh Municipal Code, which contains the Town's Zoning Law, is subject to amendment. Submission of an application to this Board does not grant the applicant any right to continued review under the Code's current standards and requirements. It is possible that the applicant will be required to meet changed standards or new Code requirements made while the application is pending.

An approval by this Board does not constitute permission, nor grant any right to connect to or use municipal services such as sewer, water or roads. It is the applicant's responsibility to apply for and obtain the Town of Newburgh and other agency approvals not within this Board's authority to grant.

The applicant hereby acknowledges, consents, and agrees to the above.

Brian Chen & Lixiao Xie

APPLICANT'S NAME (printed)

APPLICANT'S SIGNATURE

DISCLOSURE ADDENDUM STATEMENT TO APPLICATION, PETITION AND REQUEST

Mindful of the provisions of Section 809 of the General Municipal Law of the State of New York, and of the Penal provisions thereof as well, the undersigned applicant states that no State Officer, Officer or Employee of the Town of Newburgh, or Orange County, has any interest, financial or otherwise, in this application or with, or in the applicant as defined in said Statute, except the following person or persons who is or are represented to have only the following type of interest, in the nature and to the extent hereinafter indicated:

X	NONE
	NAME, ADDRESS, RELATIONSHIP OR INTEREST (financial or otherwise)
application a	disclosure addendum statement is annexed to and made a part of the petition, and request made by the undersigned applicant to the following Board or e Town of Newburgh.
X	TOWN BOARD PLANNING BOARD ZONING BOARD OF APPEALS ZONING ENFORCEMENT OFFICER BUILDING INSPECTOR OTHER
8/19 DAT	TED INDIVIDUAL APPLICANT
	CORPORATE OR PARTNERSHIP APPLICANT
	(Pres.) (Partner) (Vice-Pres.) (Sec.) (Treas.)

PROXY

٠.

(OWNER) KARLA C Ritter, DE	POSES AND SAYS THAT HE/SHE
RESIDES AT 350 N Water St	#1-9 Newburgh NY 12550
IN THE COUNTY OF Orange	<u> </u>
AND STATE OF New York	
AND THAT HE/SHE IS THE OWNER IN I	FEE OF
Tax lot 72-13-5 in the Town of Newburgh (AK	(A 39 South Plank Road)
WHICH IS THE PREMISES DESCRIBED	IN THE FOREGOING
APPLICATION AS DESCRIBED THEREI	N TO THE TOWN OF NEWBURGH
PLANNING BOARD AND Brian Chen & L	ixiao Xie IS AUTHORIZED
TO REPRESENT THEM AT MEETINGS (OF SAID BOARD.
DATED: 8/15/2018	Harla CRitter
	KARIA C Ritter OWNERS NAME (printed)
	OWNERS NAME (printed)
•	Jame Blant
NAMES OF ADDITIONAL	WITNESS' SIGNATURE
REPRESENTATIVES	Danier B. CLARINO
	WITNESS' NAME (printed)

PROXY

(OWNER) KARLA C Ritter, DEPO	OSES AND SAYS THAT HE/SHE
RESIDES AT 350 N Water St #/	-9, Newburgh, NY/2550
AND STATE OF New York	
AND THAT HE/SHE IS THE OWNER IN FE	CE OF
Tax lot 72-13-5 in the Town of Newburgh (AKA	39 South Plank Road)
WHICH IS THE PREMISES DESCRIBED IN	N THE FOREGOING
APPLICATION AS DESCRIBED THEREIN	TO THE TOWN OF NEWBURGH
PLANNING BOARD AND Maser Consulting.	P.A. IS AUTHORIZED
TO REPRESENT THEM AT MEETINGS OF	F SAID BOARD.
DATED: 8/15/2018	Hala Chitter OWNERS SIGNATURE
	KARLA C Ritter OWNERS NAME (printed)
	Duel Blance WITNESS' SIGNATURE
NAMES OF ADDITIONAL REPRESENTATIVES	Danize B. CLAPINO WITNESS' NAME (printed)
	WITNESS' NAME (printed)

Short Environmental Assessment Form Part 1 - Project Information

Instructions for Completing

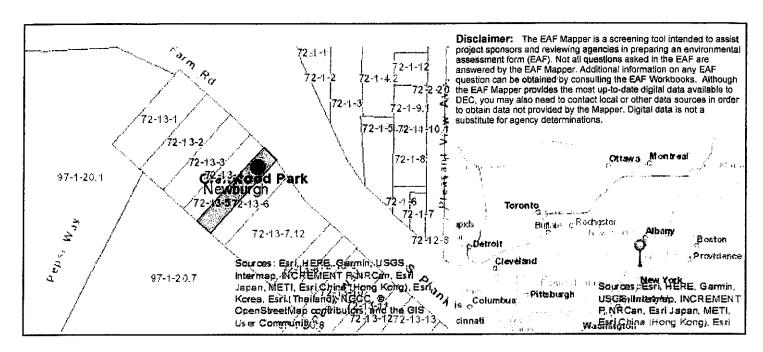
Part 1 - Project Information. The applicant or project sponsor is responsible for the completion of Part 1. Responses become part of the application for approval or funding, are subject to public review, and may be subject to further verification. Complete Part 1 based on information currently available. If additional research or investigation would be needed to fully respond to any item, please answer as thoroughly as possible based on current information.

Complete all items in Part 1. You may also provide any additional information which you believe will be needed by or useful to the lead agency; attach additional pages as necessary to supplement any item.

Part 1 - Project and Sponsor Information					
Name of Action or Project:		***************************************			
39 South Plank Road					
Project Location (describe, and attach a location map):					
39 South Plank Road, Newburgh NY 12550 - 100' south from intersection of Brookside F	arm Ro	ad & NYS Route 52			•
Brief Description of Proposed Action:					
See attached Narrative.					
Name of Applicant or Sponsor:	Telepi	none: 917-250-2517			
Brian Chen & Lixiao Xie	i.	1: c.jiong1@yahoo.com			
Address:					
11 Rapalje Road					
City/PO;		State:	Zip	Code:	
Fishkill		NY	1252	24	
1. Does the proposed action only involve the legislative adoption of a plan, le	cal law	, ordinance,	·	NO	YES
administrative rule, or regulation? If Yes, attach a narrative description of the intent of the proposed action and			hat	√	
may be affected in the municipality and proceed to Part 2. If no, continue to	•			NO	YES
 Does the proposed action require a permit, approval or funding from any of If Yes, list agency(s) name and permit or approval: 	otner go	overnmental Agency?		NO	
Town of Newburgh Planning Board (site plan), Zoning Board of Appeals (area variance), and GML 239 Referral					$ \mathbf{V} $
3.a. Total acreage of the site of the proposed action? b. Total acreage to be physically disturbed? c. Total acreage (project site and any contiguous properties) owned or controlled by the applicant or project sponsor?	0.01	ob acres			
4. Check all land uses that occur on, adjoining and near the proposed action. ☐ Urban ☐ Rural (non-agriculture) ☑ Industrial ☑ Commo ☐ Forest ☐ Agriculture ☐ Aquatic ☐ Other (some of the proposed action).	ercial	☑Residential (suburb			

5. Is the proposed action,	NO	YES	N/A
a. A permitted use under the zoning regulations?		V	
b. Consistent with the adopted comprehensive plan?		1	
6. Is the proposed action consistent with the predominant character of the existing built or natural		NO	YES
landscape?			
7. Is the site of the proposed action located in, or does it adjoin, a state listed Critical Environmental Ar	ea?	NO	YES
If Yes, identify:		✓	
8. a. Will the proposed action result in a substantial increase in traffic above present levels?		NO	YES
		1	
b. Are public transportation service(s) available at or near the site of the proposed action?		V	
c. Are any pedestrian accommodations or bicycle routes available on or near site of the proposed act	ion?	V	
9. Does the proposed action meet or exceed the state energy code requirements?		NO	YES
If the proposed action will exceed requirements, describe design features and technologies: Any proposed building improvements will be in accordance with the NYS building code.		V	
			
10. Will the proposed action connect to an existing public/private water supply?		NO	YES
If No, describe method for providing potable water:		V	П
Existing water service connection to water main in NYS Route 52		لسنا	
11. Will the proposed action connect to existing wastewater utilities?		NO	YES
If No, describe method for providing wastewater treatment:		7	
Existing on-site subsurface sanitary disposal system			
12. a. Does the site contain a structure that is listed on either the State or National Register of Historic Places?	1	NO	YES
b. Is the proposed action located in an archeological sensitive area?		<u> </u>	
		V	
13. a. Does any portion of the site of the proposed action, or lands adjoining the proposed action, contain wetlands or other waterbodies regulated by a federal, state or local agency?	1	NO	YES
b. Would the proposed action physically alter, or encroach into, any existing wetland or waterbody?		<u> </u>	
If Yes, identify the wetland or waterbody and extent of alterations in square feet or acres:		V	
14. Identify the typical habitat types that occur on, or are likely to be found on the project site. Check a		ipply:	
☐ Shoreline ☐ Forest ☐ Agricultural/grasslands ☐ Early mid-succession ☐ Wetland ☐ Urban ☑ Suburban	nal		
15. Does the site of the proposed action contain any species of animal, or associated habitats, listed		NO	YES
by the State or Federal government as threatened or endangered?	}		1 63
16. Is the project site located in the 100 year flood plain?		NO	YES
10. to the project site to each in the 100 year 1000 plant:	ŀ	1.7	163
17. Will the proposed action create storm water discharge, either from point or non-point sources?		NO	YES
If Yes, a. Will storm water discharges flow to adjacent properties? NO YES		V	
- · · · · ·	<u> </u>		
b. Will storm water discharges be directed to established conveyance systems (runoff and storm drains If Yes, briefly describe:	.)? 		

18. Does the proposed action include construction or other activities that result in the impoundment of water or other liquids (e.g. retention pond, waste lagoon, dam)?		
If Yes, explain purpose and size:	V	
19. Has the site of the proposed action or an adjoining property been the location of an active or closed solid waste management facility?	NO	YES
If Yes, describe:	V	
20. Has the site of the proposed action or an adjoining property been the subject of remediation (ongoing or completed) for hazardous waste?	NO	YES
If Yes, describe: OFF-SITE, site code: 336060, Class N, 166 South Plank Road - petroleum spill in 2001 resulted in low levels of PCE to be found in groundwater. Sampling conducted in 2011 indicates that contamination is no longer present.		V
I AFFIRM THAT THE INFORMATION PROVIDED ABOVE IS TRUE AND ACCURATE TO THE KNOWLEDGE	BEST O	F MY
Applicant sponsor name: Justin E. Dates, RLA Date: 08/07/2018		•
Signature:		



Part 1 / Question 7 [Critical Environmental No Area Part 1 / Question 12a [National Register of No Historic Places Part 1 / Question 12b [Archeological Sites] No Yes - Digital mapping information on local and federal wetlands and Part 1 / Question 13a [Wetlands or Other Regulated Waterbodies] waterbodies is known to be incomplete. Refer to EAF Workbook. Part 1 / Question 15 [Threatened or No Endangered Animal] Part 1 / Question 16 [100 Year Flood Plain] No Part 1 / Question 20 [Remediation Site] Yes



Engineers
Planners
Surveyors
Landscape Architects
Environmental Scientists

555 Hudson Valley Avenue, Suite 101 New Windsor, NY 12553-4749 T: 845.564.4495 F: 845.567.1025 www.maserconsulting.com

NARRATIVE SUMMARY AUGUST 16, 2018

39 SOUTH PLANK ROAD TAX LOT 72-13-5 TOWN OF NEWBURGH, ORANGE COUNTY, NY MC PROJECT NO. 18000173A PB # 2018-16

Maser Consulting, P.A. has developed the attached Sketch Site Plan package for the above referenced parcel. The existing tax lot (72-13-5) is approximately 0.30 acres in size and has frontage along NYS Route 52 (South Plank Road) to the northeast. The lot is currently developed with a 2-story building (1,064 sq. ft), front and rear parking areas, and other typical site improvements. The site is located within the Town's Business (B) zoning district which permits 'retail stores & personal service stores and uses; health clubs and fitness facilities' with site plan approval by the Planning Board. There are no wetlands on site and the site is not located within a Flood Plain. The project is currently serviced by water connection to the main in NYS Route 52 and has an on-site septic system. The parcel is located within the Town's Consolidated Water District and Crossroads Sewer District.

The applicant proposes to renovate the existing 2-story building (1,064 sq. ft.) for use as a licensed massage therapy and cosmetologist office with two (2) employees. These services include massages, hair removal, skin care, facials, and nail services. All services are by appointment only. Initially, the first floor of the building will be used for therapy and the second floor will be used for storage purposes. In the future, the second floor may be utilized for offices or therapy. Site work associated with the proposed use includes, restriping the existing paved area to create one (1) ADA accessible space along with four (4) standard parking spaces for a total of five (5) parking spaces. A personal service use of this size requires seven (7) parking spaces; therefore a variance of two (2) parking spaces is required from the Zoning Board of Appeals. Pre-existing non-conforming conditions exist for the following bulk requirements; lot area, lot width, front setback, and side setbacks. The building will maintain utilizing its existing water service and on-site septic system. The existing curb cut to NYS Route 52 will remain unchanged.

JED/cdr

R:\Projects\2018\18000173A-39 S. Plank Road\Correspondence\OUT\180816_Project Narrative.docx



Engineers
Planners
Surveyors
Landscape Architects
Environmental Scientists

555 Hudson Valley Avenue, Suite 101 New Windsor, NY 12553-4749 T: 845.564.4495 F: 845.567.1025 www.maserconsulting.com

NARRATIVE SUMMARY AUGUST 15, 2018

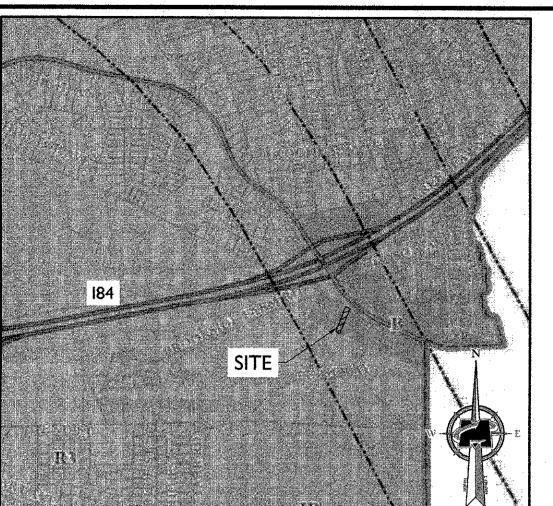
39 SOUTH PLANK ROAD TAX LOT 72-13-5 TOWN OF NEWBURGH, ORANGE COUNTY, NY MC PROJECT NO. 18000173A PB#

Maser Consulting, P.A. has developed the attached Sketch Site Plan package for the above referenced parcel. The existing tax lot (72-13-5) is approximately 0.30 acres in size and has frontage along NYS Route 52 (South Plank Road) to the northeast. The lot is currently developed with a 2-story building (1,064 sq. ft), front and rear parking areas, and other typical site improvements. The site is located within the Town's Business (B) zoning district which permits 'retail stores & personal service stores and uses; health clubs and fitness facilities' with site plan approval by the Planning Board. There are no wetlands on site and the site is not located within a Flood Plain. The project is currently serviced by water connection to the main in NYS Route 52 and has an on-site septic system. The parcel is located within the Town's Consolidated Water District and Crossroads Sewer District.

The applicant proposes to renovate the existing 2-story building (1,064 sq. ft.) for use as a physical therapy office with two (2) employees. Initially, the first floor of the building will be used for therapy and the second floor will be used for storage purposes. In the future, the second floor may be utilized for offices or therapy. Site work associated with the proposed use includes, restriping the existing paved area to create one (1) ADA accessible space along with four (4) standard parking spaces for a total of five (5) parking spaces. A personal service use of this size requires seven (7) parking spaces; therefore a variance of two (2) parking spaces is required from the Zoning Board of Appeals. Pre-existing non-conforming conditions exist for the following bulk requirements; lot area, lot width, front setback, and side setbacks. The building will maintain utilizing its existing water service and on-site septic system. The existing curb cut to NYS Route 52 will remain unchanged.

JED/cdr

R:\Projects\2018\18000173A-39 S. Plank Road\Correspondence\OUT\180815 Project Narrative.docx



VICINITY MAP SCALE: 1"=1000'

APPLICANT: BRIAN CHEN & LIXIAO XIE II RAPALJE ROAD FISHKILL, NY 12524

MINIMUM

LOT AREA

LOT WIDTH

LOT DEPTH

FRONT YARD

ONE SIDE YARD

BOTH SIDE YARDS

LOT BUILDING COVERAGE 40%

REAR YARD

MAXIMUM

OWNER: MILTON & KARLA RITTER 350 NORTH WATER ST UNIT 1-9 NEWBURGH, NY 12550

REQUIRED

15,000 SQ. FT.

TAX LOT: 72-13-5 ±13,335 SQ. FT. ±0.306 ACRES

PROPOSED

13,335 SQ. FT.

17.4'+4.4'=21.8'

ZONING:

REMARKS

PRE-EXISTING NON

PRE-EXISTING NON

PRE-EXISTING NON

PRE-EXISTING NON

CONFORMING

CONFORMING PRE-EXISTING NON

CONFORMING

CONFORMING

CONFORMING

B (BUSINESS)
USE SUBJECTED TO SITE PLAN REVIEW: RETAIL STORES & PERSONAL SERVICES
STORES AND USES, HEALTH CLUBS AND FITNESS FACILITIES.

- THE PROPERTY IS NOT WITHIN THE ONE-HUNDRED- YEAR FLOOD PLAIN AS PER FLOOD INSURANCE RATE MAP, NO. 36071 C0143E, EFFECTIVE DATE AUGUST 3, 2009.
- 2. SCHOOL DISTRICT: NEWBURGH
- 3. FIRE DISTRICT: GOODWILL FIRE
- 4. EXISTING FACILITY SERVED BY AN ON-SITE SEPTIC SYSTEM AND TOWN WATER SERVICE.

REFERENCES:

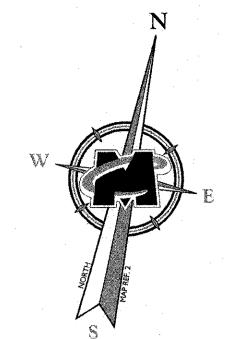
SITE BOUNDARY & EXISTING CONDITIONS SHOWN HEREON IS TAKEN FROM A MAP PREPARED BY MASER CONSULTING P.A., ENTITLED "BOUNDARY SURVEY" **DATED JUNE 18, 2018.**

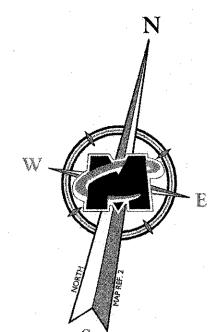
PARKING CALCULATION:

PERSONAL SERVICE FACILITY - 1 SPACE PER 150 SQ. FT. (1,064 SQ. FT. = 7 SPACES)

TOTAL PROVIDED SPACES = 5 SPACES*

* - REQUIRES A 2 PARKING SPACE VARIANCE





Engineers Planners Surveyors Landscape Architects Environmental Scientists

State of N.Y. Certificate of Authorization: 0008671 / 000882

Copyright © 2018. Maser Consulting, All Rights Reserved. This drawing and all the information contained herein is authorized for use only by the party for whom the services were contracted or to whom it is certified. This drawing may not be copied, reused, disclosed, distributed or relied upon for any other purpose without the express written consent of Maser Consulting, P.A.

FOR STATE SPECIFIC DIRECT PHONE NUMBERS VISIT:

WWW.CALL811.COM

Know what's below.

Call before you dig.

Sterling, VA

Norfolk, VA

Albuquerque, NM
Charlotte, NC

PROTECT YOURSELF

ALL STATES REQUIRE NOTIFICATION OF EXCAVATORS, DESIGNERS, OR ANY PERSON PREPARING TO DISTURB THE EARTH'S SURFACE ANYWHERE IN ANY STATE



JUSTIN E. DATES

NEW YORK REGISTERED

LANDSCAPE ARCHITECT - LICENSE NUMBER: 001964

SITE PLAN

BRIAN CHEN & LIXIAO XIE

> SECTION 72 BLOCK 13 LOT 5

TOWN OF NEWBURGH COUNTY OF ORANGE STATE OF NEW YORK

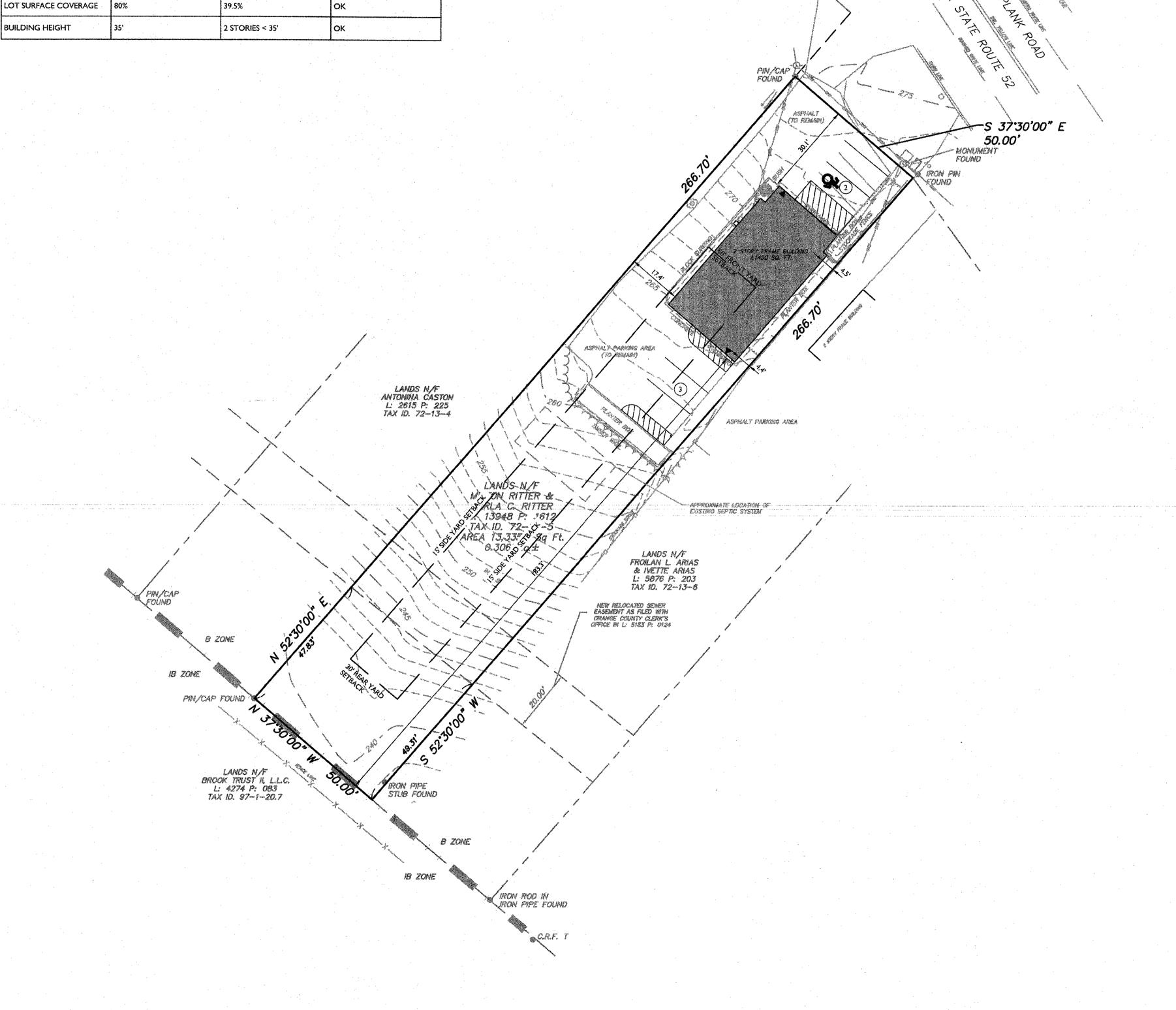



New Windsor, NY 12553 Phone: 845.564.4495 Fax: 845.567.1025

AS SHOWN 08/20/2018 18000173A

SKETCH SITE PLAN

of 01





SCALE : 1" = 20'