

RICHARD D. McGOEY, P.E. (NY & PA)
WILLIAM J. HAUSER, P.E. (NY, NJ & PA)
MARK J. EDSALL, P.E. (NY, NJ & PA)

MAIN OFFICE
33 Airport Center Drive
Suite 202
New Windsor, New York 12553

(845) 567-3100 fax: (845) 567-3232 e-mail: mheny@mhepc.com

TOWN OF NEWBURGH PLANNING BOARD REVIEW COMMENTS

PROJECT: MOZO PROPERTIES CLEARING & GRADING TIMBER HARVEST

PROJECT NO.: 14-14

PROJECT LOCATION: SECTION 4, BLOCK 1, LOT 44

PROJECT REPRESENTATIVE: LOWER HUDSON FORESTRY SERVICES

REVIEW DATE: 1 JULY 2014 MEETING DATE: 3 JULY 2014

- 1. The Applicants are proposing to remove 134 trees from 13 acres of a 14.4 acre parcel. (Approximately 10 trees per acre).
- 2. It is noted that the project is located in the Chadwick Lake Reservoir Critical Environmental Area. In accordance with Town Code, Section 100-11, any action within a critical area of environmental concern, is deemed to be a Type 1 Action.
- 3. It is recommended that the 50 foot buffer proposed to the rear of the parcel be delineated by the Applicant's Representative.
- 4. The Applicant's Representative is requested to clarify that the boundaries between the subject parcel and the residential parcels to the north are clearly identified. While not required, it is requested the Applicant's Representative address clearing of trees in close proximity to the property lines.
- 5. Security for the timber harvest is required. The Town has, in the past, required a \$5,000.00 security for sediment erosion control as well as access to the Town roadway.
- 6. Highway Superintendents comments regarding the location of the landing and driveway access should be received.
- 7. Hours of operation should be identified in the plan and approval consistent with the clearing and grading regulations.
- 8. The review of the property records identify that the parcel consists of 2 tax lots, 44.1 and 44.2. This should be clarified in the application.
- 9. The harvest area appears to be significantly less than the 13 acres identified on the 14.4 acre site. If the harvest area is less, the number of trees per acre would increase.

Respectfully submitted,

McGoey, Hauser and Edsall Consulting Engineers, D.P.C.

Patrick J. Hines Associate



JUN 2 3 2014

LOWER HUDSON FORESTRY SERVICES

April 9, 2014

JUN -20 2014

** 20 14-14

TOWN OF NEWBURGH

P.O. Box 756, Nyack, NY 10960 (845) 270-2071 www.lowerhudsonforestry.com

Dear Mr. Canfield:

Attached is an application for Clearing and Grading (Timber Harvest) for a property located on Mountain View Ave. The parcel is #4-1-44 and is owned by Mozo Properties, LLC. The parcel size is 14.4 acres of which 13 acres are being considered for timber harvesting.

All trees that are to be harvested have been marked by a Certified Forester with blue paint. Each tree is marked with a slash at 4 ½ feet off the ground and a mark on the stump at ground level. The trees to be harvested are all hardwood trees from 15" to 31" in diameter with a total of 134 trees to be removed (10 trees per acre). Other vegetation is not being removed and all precautions will be taken to minimizing damage to vegetation not marked for harvest. This includes other trees, small saplings, seedlings and ground vegetation. All trees marked for harvest will be utilized down to a 8" top diameter and tops and slash will be lopped to a height no greater than 3 feet off the ground. There will be no grading or excavation that takes place on the site during this timber harvesting operation.

Plattekill Creek forms the east boundary of the property. No trees will be harvested within 50 feet of the stream. Any tops or debris that may fall into this riparian area will be pulled back out of the riparian and lopped. No skid trails will be located in this riparian buffer area. The rest of the property does not have any other streams or wetlands on it.

The erosion control plan for this property will be the installation of erosion control measures where needed and may include water bars, rolling dips and/or water turnouts. The western portion of the property is relatively flat and water movement that would cause erosion would be non-existent due to topography. The eastern portion of the property is moderately sloped but is fairly rocky. This rock layer will aid in preventing rutting and soil disturbance by letting equipment ride over the top of the rocks. Although the ground is rocky, there will be areas of disturbed soil in the skid trails and these areas will be waterbarred and stabilized at the completion of the project. All of the skid trails on the project area are to be smoothed and left free of debris at the completion of the project. Access to the property is being made via an old farm barway that is located just south of the house that is on the property (see survey map). This area is already open and free of trees and would make a good area for a landing area. At the completion of the project this landing area will be smoothed off and all logging debris will be removed.

If you have any questions, please let me know. I can be reached via phone at (845) 270-2071 or by email at chris@lowerhudsonforestry.com. Thank you for your time on this matter and I will be speaking to you soon.

Sincerely,

Christopher Prentis, Certified Forester

617.20 Appendix B Short Environmental Assessment Form

Instructions for Completing

Part 1 - Project Information. The applicant or project sponsor is responsible for the completion of Part 1. Responses become part of the application for approval or funding, are subject to public review, and may be subject to further verification. Complete Part 1 based on information currently available. If additional research or investigation would be needed to fully respond to any item, please answer as thoroughly as possible based on current information.

Complete all items in Part 1. You may also provide any additional information which you believe will be needed by or useful to the lead agency; attach additional pages as necessary to supplement any item.

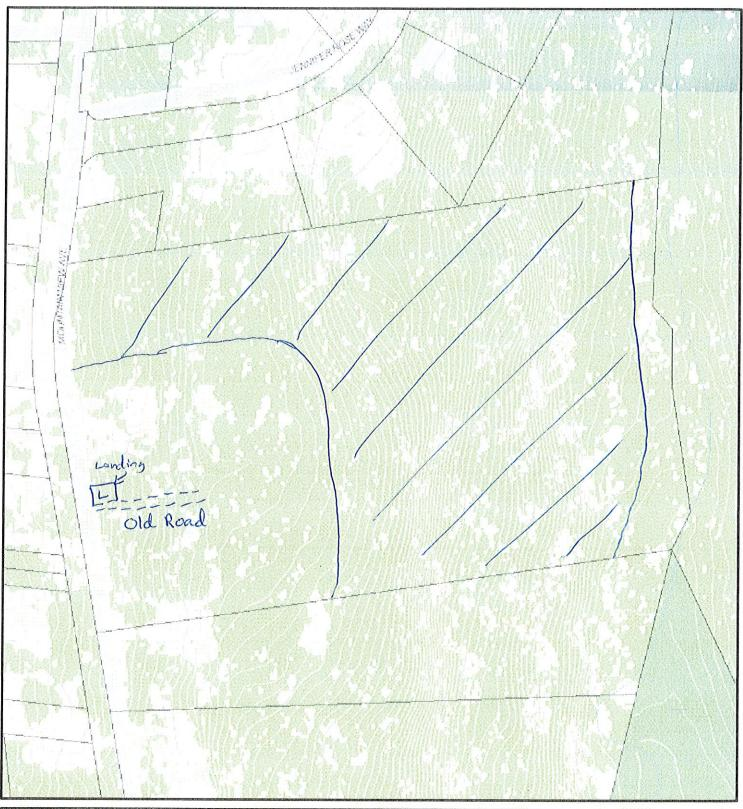
Part 1 - Project and Sponsor Information					
Ture 1. Troject and Sponsor Information					
Name of Action or Project:					
Mozo Timber Harvest					
Project Location (describe, and attach a location map):			_		···· · · · · · · · · · · · · · · · · ·
Tax parcel 4-1-44 located on Mountainview Ave					
Brief Description of Proposed Action:					· · ·
Selective timber harvest of 134 trees on 13 acres.					
Name of Applicant or Sponsor:	Telen	hone:		·	
County Logging and Landclearing Inc.	E-Ma	hone: (914) 213-4026			
Address:	E-ivia				
3 Kaprolet Lane					
City/PO:		State	7:0	Code:	
ity/PO: State: Zip					
1. Does the proposed action only involve the legislative adoption of a plan, l	ocal lav	/. ordinance.	<u> </u>	NO	YES
administrative rule, or regulation?					
If Yes, attach a narrative description of the intent of the proposed action and may be affected in the municipality and proceed to Part 2. If no, continue to	the env	ironmental resources t	hat	\checkmark	
	<u> </u>			NO	VEC
2. Does the proposed action require a permit, approval or funding from any other governmental Agency? If Yes, list agency(s) name and permit or approval:				NO	YES
Town of Newburgh Clearing and Grading permit					\checkmark
2 a Tatal agrees of the site of the greened action?					
3.a. Total acreage of the site of the proposed action? b. Total acreage to be physically disturbed?		4 acres 0 acres			i
c. Total acreage (project site and any contiguous properties) owned		<u></u>			
or controlled by the applicant or project sponsor?	14.	4 acres			
4. Check all land uses that occur on, adjoining and near the proposed action.	,				
☐ Urban ☐ Rural (non-agriculture) ☐ Industrial ☐ Comme		🛮 Residential (suburb	an)		
☑ Forest ☐ Agriculture ☐ Aquatic ☐ Other (specify)	:			
✓ Parkland					

18. Does the proposed action include construction or other activities that result in the impoundment of water or other liquids (e.g. retention pond, waste lagoon, dam)? If Yes, explain purpose and size:			NO	YES
-			\checkmark	
19	9. Has the site of the proposed action or an adjoining property been the location of an active or closs solid waste management facility?	sed	NO	YES
If	Yes, describe:		✓	
20	D. Has the site of the proposed action or an adjoining property been the subject of remediation (ong completed) for hazardous waste?	oing or	NO	YES
If	Yes, describe:		\checkmark	
<u>-</u>	AFFIRM THAT THE INFORMATION PROVIDED ABOVE IS TRUE AND ACCURATE		ECT O	E MV
K	pplicant/sponsor name: County Logging Date: 6 gnature: hmp frents			
		No, or small impact may	to la	erate arge oact
1.	Will the proposed action create a material conflict with an adopted land use plan or zoning regulations?	occur	000	eur 7
2.	Will the proposed action result in a change in the use or intensity of use of land?			
3.	Will the proposed action impair the character or quality of the existing community?			
4.	Will the proposed action have an impact on the environmental characteristics that caused the establishment of a Critical Environmental Area (CEA)?			
5.	Will the proposed action result in an adverse change in the existing level of traffic or affect existing infrastructure for mass transit, biking or walkway?			
6.	Will the proposed action cause an increase in the use of energy and it fails to incorporate reasonably available energy conservation or renewable energy opportunities?]
7.	Will the proposed action impact existing: a. public / private water supplies?			
	b. public / private wastewater treatment utilities?			
8.	Will the proposed action impair the character or quality of important historic, archaeological, architectural or aesthetic resources?			
9.	Will the proposed action result in an adverse change to natural resources (e.g., wetlands, waterbodies, groundwater, air quality, flora and fauna)?			

		No, or small impact may occur	Moderate to large impact may occur
10. Will the proposed action result in an increase in the potential for e problems?	rosion, flooding or drainage		
11. Will the proposed action create a hazard to environmental resources	s or human health?		
Part 3 - Determination of significance. The Lead Agency is respons question in Part 2 that was answered "moderate to large impact may occelement of the proposed action may or will not result in a significant advart 3 should, in sufficient detail, identify the impact, including any meat the project sponsor to avoid or reduce impacts. Part 3 should also expla may or will not be significant. Each potential impact should be assessed duration, irreversibility, geographic scope and magnitude. Also conside cumulative impacts.	cur", or if there is a need to experse environmental impact, p asures or design elements that in how the lead agency determ considering its setting, probability.	plain why a lease compl have been i nined that th bility of occ	particular lete Part 3. ncluded by ne impact urring,
Check this box if you have determined, based on the information are that the proposed action may result in one or more potentially lar environmental impact statement is required. Check this box if you have determined, based on the information are that the proposed action will not result in any significant adverse en	ge or significant adverse impand analysis above, and any sur	ects and an	
Name of Lead Agency	Date		
Name of Botto / Igonoy	Duto		
Print or Type Name of Responsible Officer in Lead Agency	Title of Responsible Off	icer	

Signature of Responsible Officer in Lead Agency

Signature of Preparer (if different from Responsible Officer)





The Subtitle

The Map Title





Orange County G.I.S. Division 22 Wells Farm Rd Goshen, New York 10924 Phone: 845.615.3790

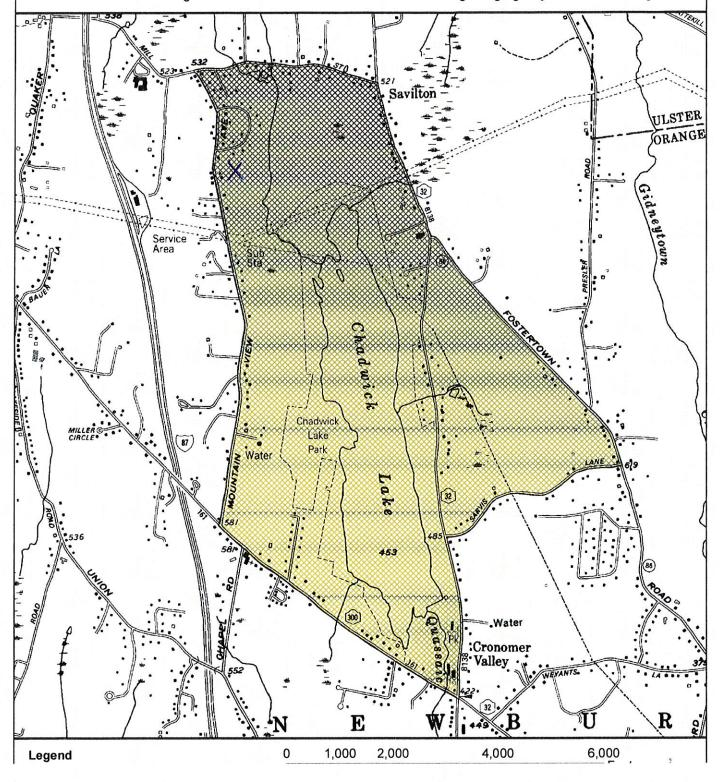
DISCLAIMER: This map is a product of Orange County Information Technology GIS Division. The data depicted here have been developed with extensive cooperation from other County departments, as well as other Federal, State and Local government agencies. Orange County make no representations as to the accuracy of the information in the mapping data, but rather, provide said information as is. Orange County expressly disclaim responsibility for damages or liability that may arise from the use of this map.

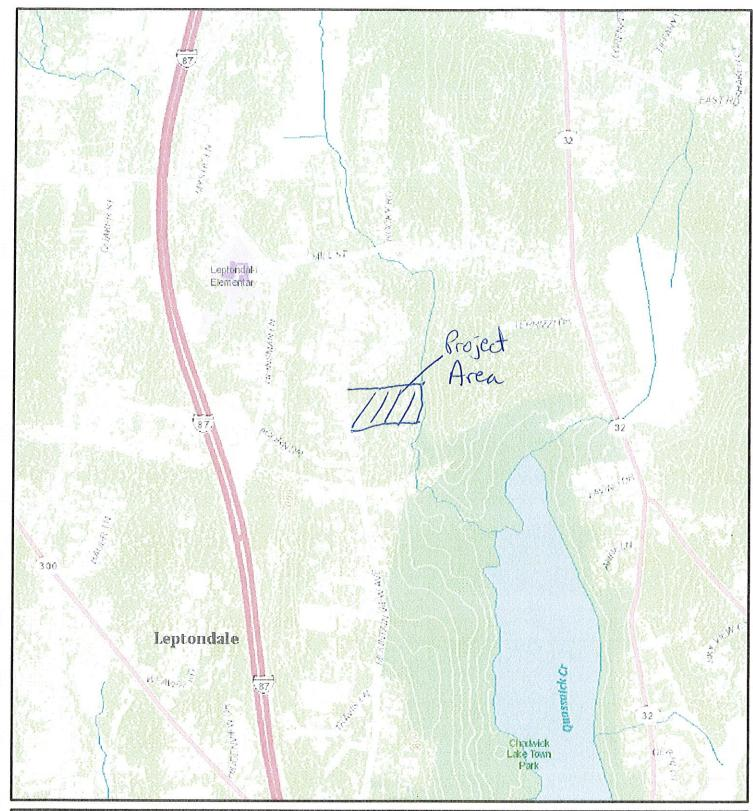
Printed: Jun 16, 2014

Chadwick Lake Reservoir Environs Critical Environmental Area (CEA)

Effective Date of Designation: 5-21-87

Designating Agency: Town of Newburgh







The Subtitle

The Map Title



Orange County G.I.S. Division 22 Wells Farm Rd Goshen, New York 10924 Phone: 845.615.3790

DISCLAIMER: This map is a product of Orange County Information Technology GIS Division. The data depicted here have been developed with extensive cooperation from other County departments, as well as other Federal, State and Local government agencies. Orange County make no representations as to the accuracy of the information in the mapping data, but rather, provide said information as is. Orange County expressly disclaim responsibility for damages or liability that may arise from the use of this map.

Printed: Jun 16, 2014