Esposito & Associates

Landscape Architecture Site Planning Golf Course Design



September 18, 2013

Mr. Douglas Gaugler NYS Department of Environmental Conservation Region 3 21 South Putt Corners Road New Paltz, NY 12561-1620

Re: Angel Rivera Tax Map 6-1-2.14 Town of Newburgh, County of Orange NYSDEC Freshwater Wetlands Permit ID 3-3346-00424/00001

Dear Doug:

Attached for your records are photographs taken on September 17, 2013 at the referenced site depicting the straw blower and straw mulch applied to the disturbed areas of the site. Seeding and mulching were completed in accordance with the approved plans.

Prior to any new disturbances and/or activities, I will make sure the site is in compliance with the approved SWPPP. As I indicated during our conversation yesterday, we are applying to the Town for an amended Clearing and Grading Permit. Once that Permit is issued, I will have the owners remove the stockpiled stumps and boulders away from and outside of the wetlands and adjacent area in appropriate upland areas.

Thank you for your attention to this matter. Should you have any questions, please do not hesitate to call our office.

Very truly yours, ESPOSITO & ASSOCIATES

Steven T. Esposito, RLA

STE:kc Enclosure

ecc: Mr. Angel Rivera

262 Greenwich Avenue, Suite B, Goshen, New York-10924 845.294.0558 Fax 845.294.0580 E-mail EandA@espositoandassociates.net Esposito & Associates










September 20, 2013





Re: Angel Rivera Tax Map 6-1-1.21 and 2.14

Dear Mr. Canfield:

Mr. Gerald Canfield

Town of Newburgh

308 Gardnertown Road Newburgh, NY 12550

Pursuant to Chapter 83 of the Town of Newburgh Town Code, attached please find the following documents for the issuance of a Clearing and Grading Permit:

- Original and one (1) copy of the Application for Clearing and Grading dated September 17, 2013.
- Two (2) sets of revised Site Plans bearing the latest revision date of 9/16/13 prepared by Hudson Land Design Professional Engineering, P.C. consisting of four (4) sheets.
- Two (2) copies of the revised Stormwater Pollution Prevention Plan bearing the latest revision date of September 18, 2013 prepared by Hudson Land Design Professional Engineering, P.C.
- Copy of our correspondence to Douglas Gaugler of the New York State Department of Environmental Conservation dated September 18, 2013 regarding his site visit.
- Check in the amount of \$150.00 made payable to the Town of Newburgh for permit fees.
- Check in the amount of \$1,200.00 made payable to the Town of Newburgh for escrow.

Please advise our office when this matter will be placed on the Town of Newburgh Planning Board agenda.

Thank you for your attention to this matter. Should you have any questions, please do not hesitate to call our office.

> Very truly yours, **ESPOSITO & ASSOCIATES**

Steven T. Esposito, RLA

STE:kc Enclosure ecc: Mr. Angel Rivera Michael Bodendorf, P.E. Daniel Sullivan, Esq.

> 262 Greenwich Avenue, Suite B, Goshen, New York 10924 845.294.0558 Fax 845.294.0580 E-mail EandA@espositoandassociates.net



Town of Newburgh 308 Gardnertown Road Newburgh, New York 12550

V = 02013 TOWN OF NEWBURGH PLANNING BOARD

Examined 20 /

é

Approved 20t f 20 Disapproved

APPLICATION FOR CLEARING AND GRADING

Fee: <u>\$150</u> Date: <u>September 16, 2013</u>

NAME OF OWNER OF PREMISES: <u>Anna Marie & Angel Rivera</u>

ADDRESS OF OWNER: ____1854 Route 300, Newburgh, NY 12550

TELEPHONE NUMBER OF OWNER _____845-629-6733

State whether applicant is owner, lessee, agent, architect engineer or

contractor: <u>Applicant is Owner</u>

Location of land on which proposed work will be done:

Section: 6 Block: 1 Lot: 1.21 and 2.14 Sub. Div: N/A

Zoning District of Property Agricultural Residential (AR) Size of Lot: 57.895 acres

Proposed Completion Date: July 2014

Name of Contractor/Agent, if other than owner: Steve Esposito, Esposito & Associates

Address 262 Greenwich Avenue, Suite B, Goshen, NY 10924 Tel: 845-294-0558

Date of Planning Board Approval: _Original approval – December 15, 2011

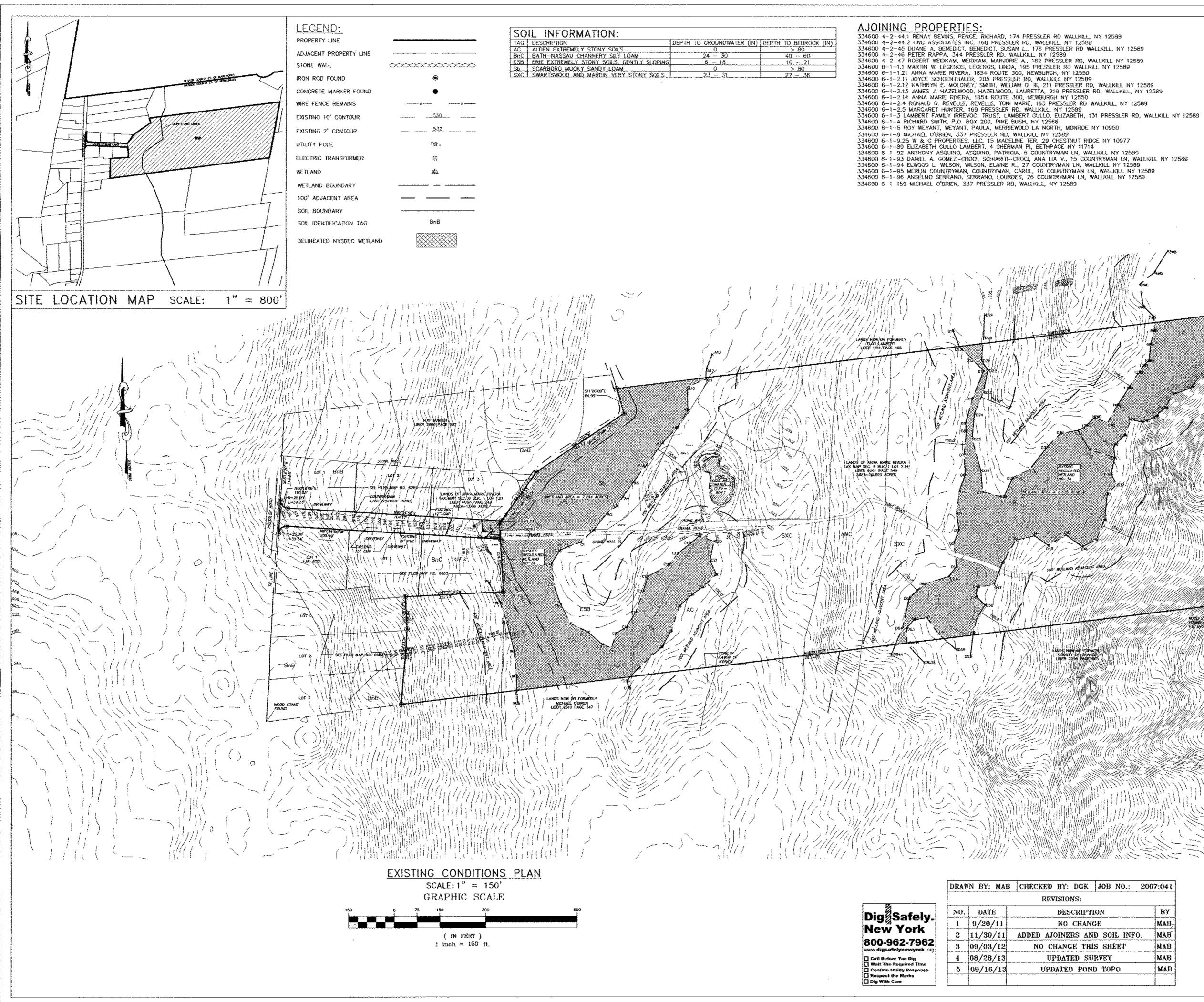
(if required)

I hereby agree to hold the Town of Newburgh harmless from any claims arising from the proposed activity. were Date: Signature of Owner

Page 2 APPLICATION FOR CLEARING AND GRADING (CON'T) State

nature and purpose of the proposed activity:

| (1) | (X) | Drawings showing the boundaries of the parcel will be conducted: |
|-----|-----|--|
| (2) | (X) | A plan showing areas proposed to be cleared, filled or graded or subjected to timber har- |
| | | vesting and nature of the vegetation affected. |
| (3) | (X) | An erosion control plan: |
| (4) | (X) | Documentation regarding permit status with the |
| | | New York State Department of Environmental |
| | | Conservation permit required must be in effect |
| | | prior to the Town's issuing a permit |
| (5) | (X) | Plans must show the type of vegetation to be |
| | | destroyed by the proposed activities along |
| | | with the planned disposition of the des- material: |
| (6) | (X) | Drainage computations prior to site |
| | | preparation and after site preparation may be required. |
| (7) | (X) | Nature of proposed activity: |
| | (X) | Clearing 3.6 Acreage |
| | (X) | Excavation1,740 Cubic Yards |
| | (X) | Filling 2,455_Cubic Yards |
| | (X) | Grading 3.4 Acreage |
| | | |



| 0 | IL INFORMATION: | | |
|----------|--|---------------------------|-----------------------|
| G | DESCRIPTION | DEPTH TO GROUNDWATER (IN) | DEPTH TO BEDROCK (IN) |
| ~ | ALDEN EXTREMELY STONY SOLLS | 0 | > 80 |
| <u>C</u> | BATH-NASSAU CHANNERY SILT LOAM | 24 - 30 | 40 ~ 60 |
| 8 | ERIE EXTREMELY STONY SOILS, GENILY SLOPING | 6 - 18 | |
| | SCARBORO MUCKY SANDY LOAM | 0 | > 80 |
| (C] | SWARTSWOOD AND MARDIN VERY STONY SOLS | <u>23 – 31</u> | 27.~ 36 |

| | DRAWN | BY: | MAB | CHECKED | BY: | ÐGK |
|---|-------|------|-----|---------|------|-------|
| , | | | | REV | ISIO | NS: |
| | NO. | DATE | | | DES | CRIPT |

| NO. | DATE | DESCRIPTION | | | |
|-----|----------|-------------------------------|--|--|--|
| 1 | 9/20/11 | NO CHANGE | | | |
| 2 | 11/30/11 | ADDED AJOINERS AND SOIL INFO. | | | |
| 3 | 09/03/12 | NO CHANGE THIS SHEET | | | |
| 4 | 08/28/13 | UPDATED SURVEY | | | |
| 5 | 09/16/13 | UPDATED POND TOPO | | | |
| | | | | | |

PROJECT INFORMATION:

| PARCEL OWNER: | ANNA MARIE RIVERA, 1854 ROUTE 300, NEWBURGH, NY 12550 |
|-------------------|---|
| PROJECT ENCINEER: | HUDSON LAND DESIGN P.C., 174 MAIN STREET, BEACON NY 12508 |
| PARCEL LOCATION: | COUNTRYMAN LANE, NEWBURGH NY |
| TAX PARCEL ID; | 61-21 & 6-1-2.14 |
| PARCEL AREA: | 1.006 ACRE AND 56.895 ACRES RESPECTIVELY |
| ZONING DISTRICT: | AR AGRICULTURE RESIDENTIAL |
| WATER SUPPLY: | PRIVATE |
| SEWAGE DISPOSAL: | PRIVATE |
| | |

MAP REFERENCES:

EXISTING FEATURES AS SHOWN ON THIS MAP ARE TAKEN FROM A SURVEY ENTITLED "LAND SURVEY MAP PREPARED FOR RIVERA, SITUATE IN THE TOWN OF NEWBURCH ORANGE. COUNTY, NY, DATED SEPTEMBER 2, 2007, PREPARED BY J. CHARLES BOOLUKOS, P.L.S., 2. NYSDEC WETLANDS SHOWN ON THIS MAP WERE FLAGGED BY ECOLOGICAL SOLUTIONS ON JULY 8, 2007. 3. EXISTING TOPOGRAPHY IS TAKEN FROM AERIAL PHOTOGRAMETRY PROVIDED BY ORANGE

COUNTY. CONTOURS ARE A 2' INTERVAL. 4. EXISTING POND AS-BUILT AND CLEARED TREE LINE (DENUDED AREA) AT DWELLING LOCATION WERE SURVEYED BY J. CHARLES BOOLUKOS, P.L.S. IN AUGUST 2013 AND SEPTEMBER 2013. AND PROVIDED ON AN UPDATED MAP ENTITLED "LAND SURVEY MAP PREPARED FOR RIVERA, SITUATE IN THE TOWN OF NEWBURGH, ORANGE COUNTY, NEW YORK, LATEST REVISION ON SEPTEMBER 14, 2013.

EXISTING CONDITIONS PLAN RIVERA

COUNTRYMAN LANE TOWN OF NEWBURGH ORANGE COUNTY, NEW YORK TAX ID: 6-1-1.21 & 6+1-2.14 SCALE: 1" = 150' AUGUST 8, 2011



, 4000, 57678, 9874, 1482. |178940, 684 x945, 446, 3359 |178||54087,04, 698459, ---

BX

MAB

MAB

MAB

MAB

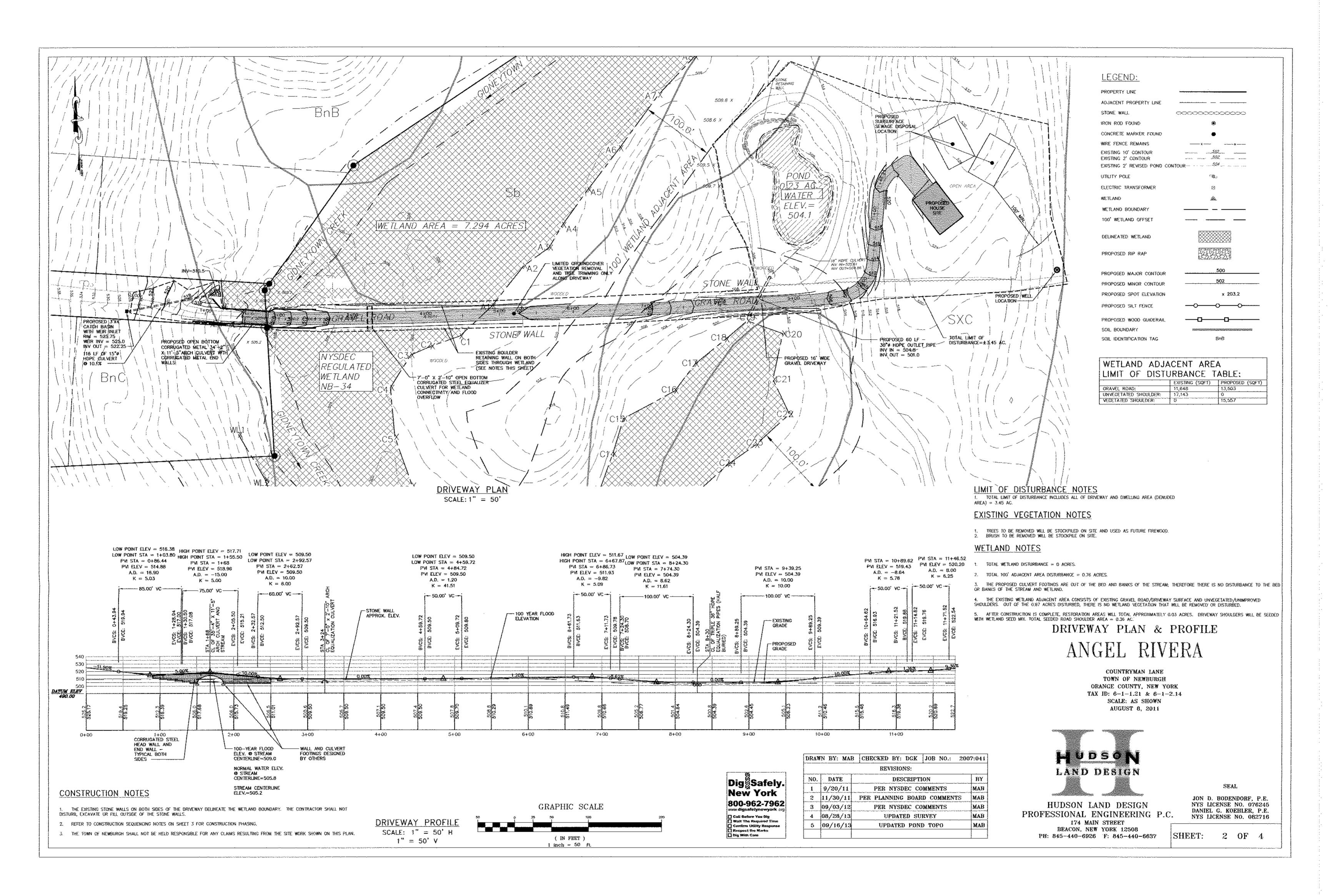
MAB

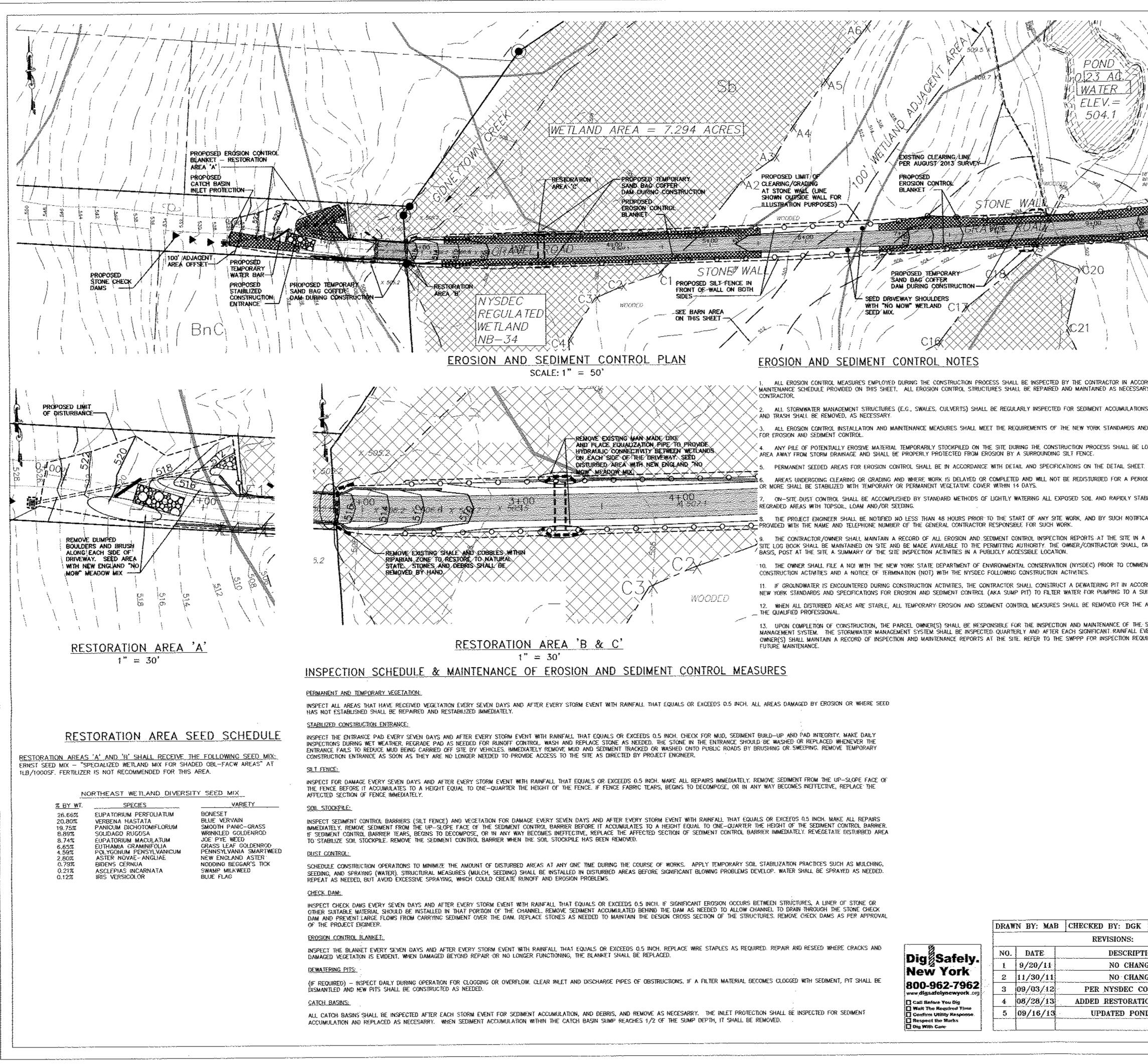
HUDSON LAND DESIGN PROFESSIONAL ENGINEERING P.C. 174 MAIN STREET BEACON, NEW YORK 12508 PH: 845-440-6926 F: 845-440-6637

SEAL

JON D. BODENDORF, P.E. NYS LICENSE NO. 076245 DANIEL G. KOEHLER, P.E. NYS LICENSE NO. 082716

SHEET: 1 OF 4





| DRAW | 'N BY: MAB | CHECKED BY: DGK |
|------|------------|------------------|
| | | REVISIONS: |
| NO. | DATE | DESCRIPTIO |
| 1. | 9/20/11 | NO CHANG |
| 2 | 11/30/11 | NO CHANG |
| 3 | 09/03/12 | PER NYSDEC COL |
| 4 | 08/28/13 | ADDED RESTORATIO |
| 5 | 09/16/13 | UPDATED POND |
| 5 | 09/16/13 | UPDATED |

| | | ····· | | | | |
|--|--|--|--------------------------------|--|--|--|
| | SOIL STOCKPILE CONSTRUCTION STAGING AREA | LEGEND: PROPERTY LINE ADJACENT PROPERTY LINE STONE WALL IRON ROD FOUND CONCRETE MARKER FOUND WIRE FENCE REMAINS EXISTING 10' CONTOUR EXISTING 2' CONTOUR | | | | |
| HOPE CULERT | $1 \sqrt{3}$ | UTILITY POLE ELECTRIC TRANSFORMER | (a) | | | |
| 1 Nor 505.54 1 D 7=504.46 | N N P | | × | | | |
| | the production of the second s | | stic. | | | |
| \$ {\\ | | WETLAND BOUNDARY | | | | |
| | TOTAL LIMIT OF | | | | | |
| | BISTURBANCE=±3.45 AC. | DELINEATED WETLAND | | | | |
| | | PROPOSED MAJOR CONTOUR | 500 | | | |
| | | PROPOSED MINOR CONTOUR | 502 | | | |
| | | PROPOSED SPOT ELEVATION | × 203.2 | | | |
| A L | | PROPOSED SILT FENCE | · | | | |
| | | PROPOSED CONSTRUCTION ENTRANCE | KOKOKOKOKOKO | | | |
| meensitely a | | PROPOSED EROSION CONTROL BLANKET | | | | |
| dance with the Y by the . sediment | 2. ESTABLISH THE LIMIT OF DISTURBANCE FOR PROP 3. INSTALL STABILIZED CONSTRUCTION ENTRANCE AS 4. INSTALL ALL SILT FENCE AS SHOWN ON THIS PLA | S DEPICTED ON THE PLAN. | WITH THE PROPOSED DRIVEWAY, | | | |
|) specifications Icated IN an | 5. PRIOR TO FURTHER CONSTRUCTION ACTIVITIES, CO PRE-CONSTRUCTION SITE ASSESSMENT TO VERIFY PLAN HAVE BEEN ADEQUATELY INSTALLED ENSUR CONSTRUCTION. | ONTRACTOR SHALL CONTACT THE PROJECT EN THAT THE APPROPRIATE EROSION AND SEDI | MENT CONTROLS SHOWN ON THIS | | | |
| | 6. COMMENCE WORK ON RESTORATION AREA 'A & B STOCKPILE WITH SILT FENCE. SEED AREA 'A' WIT | | | | | |
|) of 21 days | 7. INSTALL SAND BAG COFFER DAMS AT CULVERT LI DE-WATERING AS NECESSARY (5 DAYS). | OCATION AND BEGIN CULVERT AND END WALL | FOOTING WORK. PROVIDE | | | |
| luzing the | INSTALL CULVERT, HEAD AND END WALLS ON FOOTINGS (15 DAYS). | | | | | |
| tion, shall be | 9. AFTER FOOTINGS AND CULVERT HAVE BEEN INSTA SEEDING WITH THE WETLAND MIX SPECIFIED ON TH | | | | | |
| LOG BOOK. THE | 10. INSTALL SAND BAG COFFER DAM AT RESTORATION | N AREA "C" (2 DAYS). | | | | |
| A MONTHLY | . BEGIN WORK IN RESTORATION AREA 'C' - REMOVE EARTH DIKE AND INSTALL EQUALIZATION CULVERT (2 DAYS). | | | | | |
| CING | 12. AFTER EQ. CULVERT IS INSTALLED, SEED DISTURB WITH THE WETLAND MIX SPECIFIED ON THIS SHEET | | | | | |
| DANCE WITH TABLE LOCATION, | 13. INSTALL SAND BAG COFFER DAM AT STA. 8+40 (| (1 DAY). | | | | |
| PPROVAL OF | 14. INSTALL EQUALIZATION CULVERTS AND BACKFILL (| (1 DAY). | | | | |
| | 15. AFTER EQ. CULVERTS ARE INSTALLED, SEED DIST. WETLAND) WITH THE WETLAND MIX SPECIFIED ON | | | | | |
| tofoawater Int. The Rements and | 16. FINISH CRADE REMAINDER OF DRIVEWAY UP TO H CONTRACTOR SHALL NOT DISTURB OUTSIDE OF ST | | | | | |
| | 17. EROSION CONTROL MEASURES SHALL BE INSPECTI EROSION CONTROL MEASURES BASED ON SITE CO | | RUCTION ACTIVITIES, ADDITIONAL | | | |
| | 18. REMOVE EROSION AND SEDIMENT CONTROLS WHE | | FD | | | |
| | | | | | | |
| | | | | | | |

EROSION & SEDIMENT CONTROL AND RESTORATION PLAN ANGEL RIVERA

COUNTRYMAN LANE TOWN OF NEWBURGH ORANGE COUNTY, NEW YORK TAX ID: 6-1-1.21 & 6-1-2.14 SCALE: AS SHOWN AUGUST 8, 2011



| JOB NO.: | 2007:041 |
|-----------|------------|
| ON | BY |
| E | MAB |
| Æ | MAB |
| MMENTS | MAB |
| ON AREA D | MAB |
|) TOPO | MAB |
| | i 1 |

| HUDSON LAND DESIGN PROFESSIONAL ENGINEERING P.C 174 MAIN STREET | , NYS , DANI | D. BOD LICENSI EL G. K LICENSI | C NO. C OEHLEF |)7624 R, P. |
|---|-----------------|---|-------------------|----------------|
| BEACON, NEW YORK 12508 | SHEET: | 3 | OF | 4 |

SEAL. JON D. BODENDORF, P.E.

NYS LICENSE NO. 076245 DANIEL G. KOEHLER, P.E. NYS LICENSE NO. 082716

